COOPER CEMETERY

Introductory Notes

WHO:

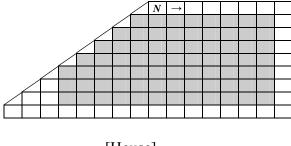
This grouping covers those individuals whose names are recorded, from grave markers, prior transcription efforts or town records, as being buried in the Cooper Cemetery in Sunapee.

• Information is presented alphabetically, by last name, and entries include both married and maiden names, if known.

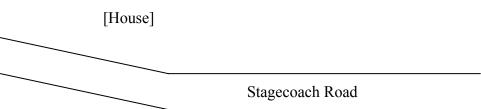
WHAT:

Each entry includes a picture, cemetery chart, inscriptions for all known marker types (memorial, locational, corner, etc), and any additional information available from town or gravesite records.

WHERE: Entries are provided for current markers in the shaded section shown.



Cooper Cemetery Stagecoach Road, Sunapee



WHEN: Information is current as of 7 July 2007.

WHY:

This work is presented to the town of Sunapee, NH for the benefit of genealogists and others seeking detailed information regarding Sunapee burials at this location.

NOTE:

The following individual is identified within Sunapee Cemetery Transcriptions by Ethel Norris as buried within this cemetery. Neither markers nor locational information have been found regarding this burial and, as a result, an entry for this individual is <u>not</u> included in this grouping.

Researchers are urged to review the transcription information recorded by both Ethel Norris (ca. 1918, with additional genealogical information) and Joseph Hill (1989) also available at the Abbott Library, Sunapee.

• Walker, Nancy R., wife of Willard J. Walker, died July 11, 1882, age 74 years, 11 months, 19 days

Karl R. Jonas Sunapee, NH 7 July, 2007

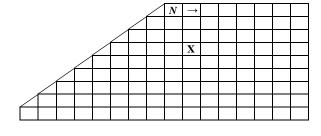


Owner of Record:	Unknown
Lot Number:	Unknown
Grave Marker(s):	Headstone
Other Marker(s):	

FRONT BACK

Mr.
Gideon Angel
Died Nov. 21,
1838
Age 87 years

Additional Information Source(s)



Cooper Cemetery Stagecoach Road, Sunapee

Approximate Grave Location Signified by "X"

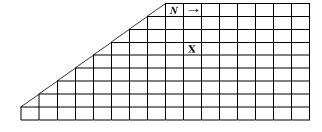
[House]

	NA SOFT
が対対	A LIST THE

Owner of Record:	Unknown
Lot Number:	Unknown
Grave Marker(s):	Headstone
Other Marker(s):	

Sarah
Wife of
Gideon Angel
Died April 22,
1824
Age 77 years

Additional Information Source(s)



Cooper Cemetery Stagecoach Road, Sunapee

Approximate Grave Location Signified by "X"

[House]

BAILEY, Elizabeth C.



Owner of Record: Unknown
Lot Number: Unknown
Grave Marker(s): Monument

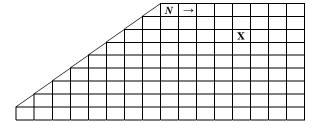
Other Marker(s): Foot (3) Ellen, Myra, Mother

FRONT BACK
[west side] [east sid
Myra F

Moses F. Knowlton Died Nov. 9, 1854 Age 38 [east side]
Myra F.
Daughter of
Moses F. & Elizabeth C.
Knowlton
Died
Aug. 14, 1856
Age 14 months

Additional Information Source(s)

KNOWLTON Ellen A. Knowlton, 1847 – 1921 Elizabeth C. Bailey, wife of M.F. Knowlton, 1822 - 1913 Written at top of marker Written on south side of marker Written on north side of marker



Cooper Cemetery Stagecoach Road, Sunapee

Approximate Grave Location Signified by "X"

[House]

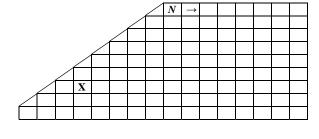
BLAISDELL, Christopher S.

STREET, STREET	
Sales and the sales and the sales are the sa	100
	FR
STATE OF THE PARTY	
STATE OF THE PARTY	STATE OF
人。 自然的是他们是一个一个	
	想想名
《 10 12 15 15 15 15 15 15 15 15 15 15 15 15 15	
《大學》,但是由於於於於於於於於於於於於於於於於於於於於於於於於於於於於於於於於於於於於	
The state of the s	3 3 2
A STATE OF THE STA	
281 ES R TA CHILL	
	三方公顷
公司	
是是《2》 (1921年)	5 9 11 5
	Bert Hall
A SECOND STATE OF THE SECO	Mary Mary

Owner of Record:	Unknown
Lot Number:	Unknown
Grave Marker(s):	Memorial
Other Marker(s):	

Jerome Blaisdell
Died Feb. 20, 1898
Age 78 years 10 months
Christopher S.
Died Apr. 16, 1856
Age 63 years
Ruth H. Blaisdell
Died Apr. 23, 1856
Age 65 years

Additional Information Source(s)



Cooper Cemetery Stagecoach Road, Sunapee

Approximate Grave Location Signified by "X"

[House]

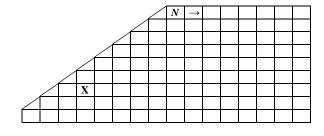
TO SERVICE STREET, SERVICE STR	20 10 00 10
Established States	ined into
	第
CANADA COMPANION	2017 SES (ASSES)
一个工程 网络拉拉斯	7
	TO SECURE W
第4章 原从原则的东西图题	
	PORTON A
《一个工作》	
100000 B 1000000 B 100000 B 1000000 B 100000 B 100000 B 100000 B 100000 B 100000 B 100000 B 1000000 B 100000 B 1000000 B 100000	
Commence of the second	A CARNET
	外次等级经济
元系。《是中国图》2019.525到A	3.30
	第一个人的现在
The same of the sa	The second

Owner of Record:	Unknown
Lot Number:	Unknown
Grave Marker(s):	Memorial
Other Marker(s):	

FRONT

Jerome Blaisdell
Died Feb. 20, 1898
Age 78 years 10 months
Christopher S.
Died Apr. 16, 1856
Age 63 years
Ruth H. Blaisdell
Died Apr. 23, 1856
Age 65 years

Additional Information Source(s)



Cooper Cemetery Stagecoach Road, Sunapee

Approximate Grave Location Signified by "X"

[House]

MANA THE RESIDENCE OF THE PARTY	ă.
	ā.
STATE OF THE PERSON OF THE PER	4
设备的证据公司,不是代表的证明,并且是否的证据的证据	4
	ă.
与 自己的	4
	8
	ā.
一种 1400 00 00 00 00 00 00 00 00 00 00 00 00	a.
	ă.
A STATE OF THE SOUTH OF THE PARTY.	ā.
2000年1月1日 (1990年) (19	ā.
	8.
10 Man (12 man) 12 man (12 man) 12 ma	ă
设置 计设备设置 经营业的 经产品	4
SERONS REMOVED	ā.
The state of the s	ă.
THE PETO STORE	ă.
	ā.
The sale of the	ā.
"我们是我们的的人,我是一种人的人的人,我们就是我们的	8.
	ă
1962年1月1日 日本	ă.
	ă.
	ā.
A M SECRETARIAN SHIPS AND A	ā.
A TANK TO SECURE AND ADDRESS OF THE PARTY OF	ž.
	ä
A CONTRACTOR OF THE PARTY OF TH	N.

Owner of Record:	Unknown
Lot Number:	Unknown
Grave Marker(s):	Memorial
Other Marker(s):	

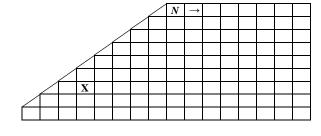
ERONT

Lenity M. Blaisdell
Wife of
Jerome Blaisdell
Died Feb. 2, 1908
Age 84 years

BACK

BACK

Additional Information Source(s)



Cooper Cemetery Stagecoach Road, Sunapee

Approximate Grave Location Signified by "X"

[House]

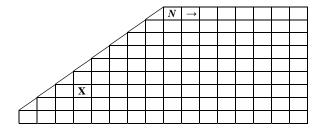
NAME OF TAXABLE PARTY OF TAXABLE PARTY.	
ENGLAND OF THE PARTY OF THE PAR	
TO SECURE AND ADDRESS OF THE PARTY OF THE PA	
THE REPORT OF THE PARTY OF THE	
NAME OF THE PROPERTY OF THE PARTY OF THE PAR	
DECEMBER 1997 AND STREET AND STRE	
- Company of the Comp	
Manager of British Control of the Co	
CHEST CONTROL OF CONTR	
BACKS STANSANDER CONTROL OF THE STANSANDER C	
Committee of the commit	
THE RESERVE OF THE PROPERTY OF	
2015 (\$ 11) PATE AND SERVICE STREET, SERVICE S	
S. S. S. S. SERVICE SE	
(2) 日本の日本の日本の日本の日本の日本の日本の日本の日本の日本の日本の日本の日本の日	
PARTY AND STREET AND S	
· · · · · · · · · · · · · · · · · · ·	
A STATE OF THE PARTY OF THE PAR	
图 · A · A · A · A · A · A · A · A · A ·	
在1000mm (1000mm) (10	
CONTRACTOR OF THE PARTY OF THE	
A STATE OF THE PARTY OF THE PAR	
THE RESIDENCE OF THE PARTY OF T	

Owner of Record:	Unknown
Lot Number:	Unknown
Grave Marker(s):	Memorial
Other Marker(s):	

FRONT

Jerome Blaisdell
Died Feb. 20, 1898
Age 78 years 10 months
Christopher S.
Died Apr. 16, 1856
Age 63 years
Ruth H. Blaisdell
Died Apr. 23, 1856
Age 65 years

Additional Information Source(s)



Cooper Cemetery Stagecoach Road, Sunapee

Approximate Grave Location Signified by "X"

[House]



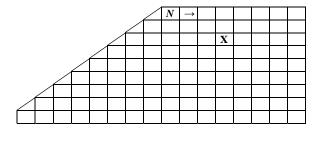
Owner of Record:	Unknown
Lot Number:	Unknown
Grave Marker(s):	Memorial, dual
Other Marker(s):	
	·

FRONT BACK

Charles A. Knowlton Meroa D. Cobleigh
Nov. 21, 1846 His wife
Jan. 6, 1925 Dec. 6, 1850
Nov. 30, 1916

"Live & let live" "at rest"

Additional Information Source(s)



Cooper Cemetery Stagecoach Road, Sunapee

Approximate Grave Location Signified by "X"

[House]

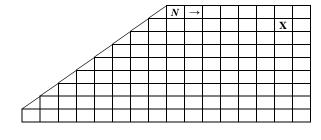
THE RESIDENCE THE PROPERTY OF
the state of the s
公司
The second secon
(A) 是有一种的一种,所以是一种的一种,但是一种的一种的一种的一种的一种的一种的一种的一种的一种的一种的一种的一种的一种,但是一种的一种的一种的一种的一种的一种的一种的一种的一种的一种的一种的一种的一种的一
Selection of the select
Control of the Contro
Spirit Property and the Control of t
WHEN THE COLUMN THE PROPERTY OF THE PARTY OF
Rought Wall and Street Control of the Street
Commence of the second
计是 1985 新疆和西班牙斯
(1) 10 10 10 10 10 10 10 10 10 10 10 10 10
7.67
在1000mm 1000mm 10000mm 1000mm 1000mm 1000mm 1000mm 1000mm 10000mm 10000mm 10000mm 10000mm 1000mm 1000mm 1000mm 1000mm 1000mm 1000mm 1000mm 1000mm 10
是一个一个一个一个一个一个一个一个一个一个一个一个一个一个一个一个一个一个一个
THE RESERVE OF THE PARTY OF THE

Owner of Record: Lot Number:	Unknown Unknown
Grave Marker(s):	Headstone
Other Marker(s):	

FRONT BACK

Betsey
Wife of
Josiah Currier
Died
Jan. 25, 1867
Age 80

Additional Information Source(s)



Cooper Cemetery Stagecoach Road, Sunapee

Approximate Grave Location Signified by "X"

[House]

CURRIER, Bradford

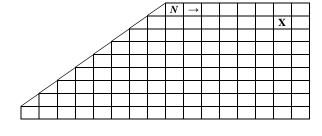
295F35277 F33448.34748	STATE OF STREET STATE OF	SHEET TO SHEET WAS A SHEET OF THE SHEET OF T
2-2-000	AND THE RESERVE	"阿尔斯斯斯斯斯斯斯斯斯斯斯斯斯斯斯斯斯斯斯斯斯斯斯斯斯斯斯斯斯斯斯斯斯斯斯斯
ACCESS TO A STATE OF THE STATE	STANCE OF STANCE	Charles of the Assessment
2547-45-150 E-00E	SMILE STATE OF THE	
ALC: NAME OF THE PARTY		
THE PERSON NAMED IN COLUMN		A 1 CONTRACTOR OF STR
	A STATE OF THE STA	In Reference State Co.
SECTION OF THE PARTY	State of the last	
の一方法の場合を行うして	THE PERSON NAMED IN	
Control of the Control	CONTRACTOR OF THE PARTY	
STOREST CONTRACTOR	Control of the Contro	10 Control of the Con
MANUFACTURE AND ADMINISTRATION OF THE PARTY	Service Company of the Company of th	
ALC: 1000 NO. 100		THE RESERVE OF THE PARTY OF THE
	25 46 2 3 2 3 2 3 2 3	Party State of the State of the State
THE REAL PROPERTY.	22 TO 10	
20 - 10 miles 12 - 12 - 12 - 12 - 12 - 12 - 12 - 12	December 1987 The manual of	THE RESERVE OF THE RESERVE OF
	A STATE OF THE PARTY OF THE PAR	THE RESERVE OF THE PERSON OF T
STATE OF THE PARTY OF	Company of the last	
POROR SERVICE DA		
-8902532023006		TEST CONTRACTOR
F-30 B 25 S F-25 F-3	AND STREET, ST	AND RESIDENCE AND ADDRESS.
	A CONTRACTOR	AND THE RESERVE OF THE PERSON NAMED IN
THE PROPERTY OF THE PARTY OF TH	COLUMN TO STREET	HILL CONTRACTOR
363 J. 1013	PART OF BUILDING	
	NAME OF TAXABLE PARTY.	A 100 A
CASE CANADA CONTRACTOR		A STATE OF STREET
STATE OF THE PARTY		E 1 1 1 1 1 1 1 1 1 1 1 1 1 1 1 1 1 1 1
The state of the s	\$1.00 MARKET STATES	电影响应用图
		Control of the Contro
CO. 100 Per 1 Co. 10		10000
Control of the Contro	THE THE RE	9 (1) (1) (4) (1)
THE PURCH WHEN THE	PERSONAL PROPERTY.	The second second
Extra Contraction of the		A STATE OF THE STA
SHALL THE RESIDENT	Approx. T. Calabar Class C.	Market Stranger
AND LONG THE RESERVE	AND THE REAL PROPERTY.	THE RESERVE OF THE PARTY OF THE
CONTRACTOR OF THE PROPERTY OF		CONTRACTOR OF THE PARTY OF THE
DELETE STATE 1	ALC: NO TO A	\$1000 E \$600,700 E \$60.00
ALC: A COMPANY OF THE PARKS	Man Million of California	
The second second	Mark Control of the C	CHARGE STATE OF THE STATE OF
THE WAR STREET, SQUARE,	ERSON NO.	Transfer of the last of the la
The State of the S	200	STATE OF THE PARTY
	The second second	100 Sept 100
1000 To 1000	ALBERTA SERVICE	A Company of the Company
THE PART OF THE PART OF	Designation of the Control	SHOW THE PARTY OF
\$250 ALC: NO. (27 No.)	THE RESERVE OF THE PARTY OF THE	

Owner of Record:	Unknown
Lot Number:	Unknown
Grave Marker(s):	Headstone
Other Marker(s):	

FRONT BACK

Bradford Currier
Died
July 15, 1881
Age 62 years 8 months
& 19 days

Additional Information Source(s)



Cooper Cemetery Stagecoach Road, Sunapee

Approximate Grave Location Signified by "X"

[House]

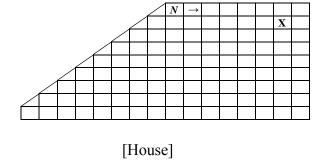
	Justaa A	इंग्रह्माहरू)	9
-/-	AKS		
			100

Owner of Record:	Unknown
Lot Number:	Unknown
Grave Marker(s):	Headstone
Other Marker(s):	

FRONT BACK

Josiah Currier
Died
Dec. 28, 1837
Age 54

Additional Information Source(s)



Cooper Cemetery Stagecoach Road, Sunapee

Approximate Grave Location Signified by "X"

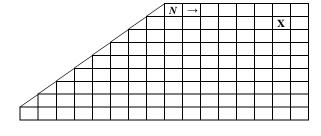
STATE OF STATE OF STATE OF	N.C. WHITE CO. CO.	THE RESERVE THE PERSON	CONTRACTOR OF THE PARTY OF THE
	- PROF. C	Section 1	200
Activities to the second			
THE RESERVE ASSESSMENT	Section 1		300 456
			PEPSAT PROM
	MEETS 2500		Secretary Secretary
paller of the state of the state of	- T-	ST SECTION	97 365 200
Service of the service of	1.50 41.70 (20.0 0	Allen Cole J	200
ESTABLISH THE STATE OF	× 23.0904	4980 DBI	F0302
STATE OF STREET	A 30 20 W	OF BUILDING	500
MCC CONTRACTOR	THE STREET	800	Street, P.
STATE OF THE PARTY		market and	1000
124 S 200 (SW	AND THE PARTY.	SAME TO SERVE	100
A CONTRACTOR OF THE PARTY OF TH	STERLINGS.	DOMEST .	No. of the last
			35-35-33
		00020127174	2.000
CONTROL OF THE REAL PROPERTY.	a Covered	SIGNE IN	0000000
	State Street		100000
The State of the S	AND THE SUITE	Entrate into	Day of the
TO THE LOCAL PROPERTY.		THE PERSON	1005.00
	10 15 5 5 3 3 S	E 11/2019	
		DITONATION I	
6-3-5-6-22	STEELS 18-4	MINISTER OF	10000
Market Com	STATE OF THE PARTY OF	10000000000000000000000000000000000000	1000 A
A DE SECRET SAN SERVICE		阿朗 尔巴斯克	San Park
		No team of the	B-827552
	808 P 756	10 SECTION 12	
THE PERSON NAMED IN		《阿萨·斯斯	- 1950
日本で、 本 1 mo また の名		A STATE OF	600000000000000000000000000000000000000
		E TOWN	100 P. CO.
		P 2004 200	1000 A 1000 M
		No. of the Party	1000
711502			5.150AS
			15-00-000
	SCHOOL STATE	CONTRACTOR OF THE PARTY OF THE	4 10
		4	ATT (8.75)
	3K365	位的一个	0.49999
12 Page 12 12 12 12 12 12 12 12 12 12 12 12 12	Street 998	Commence of the last	分 集 化2000 E

Owner of Record:	Unknown
Lot Number:	Unknown
Grave Marker(s):	Headstone
Other Marker(s):	

FRONT BACK

Mary
Wife of
Bradford Currier
Died
Nov. 11, 1876
Age 61

Additional Information Source(s)



Cooper Cemetery Stagecoach Road, Sunapee

Approximate Grave Location Signified by "X"

[House]

FLANDERS, Jonathan

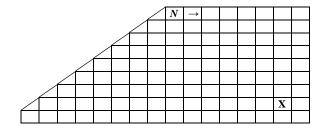
UOUTH YEAR TELANOLIS	1
OIED	No. of Concession, Name of Street, or other Persons, or other Pers
San 16, 1877	
	1000

Owner of Record:	Unknown
Lot Number:	Unknown
Grave Marker(s):	Headstone
Other Marker(s):	

FRONT BACK

Jonathan Flanders
Died
Sept. 15, 1877
Age 86 years

Additional Information Source(s)



Cooper Cemetery Stagecoach Road, Sunapee

Approximate Grave Location Signified by "X"

[House]

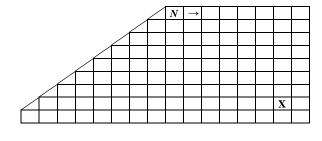
FLANDERS, Saphronia

E. BB TRS.	の語のでは、一番では、はなったが
	SALES AND COMPANY

Owner of Record:	Unknown
Lot Number:	Unknown
Grave Marker(s):	Headstone
Other Marker(s):	

Saphronia
Wife of
Jonathan Flanders
Died Mar. 15, 1891
Age 88 years

Additional Information Source(s)



Cooper Cemetery Stagecoach Road, Sunapee

Approximate Grave Location Signified by "X"

[House]

FLANDERS, Thankful N.

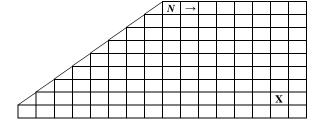


Owner of Record:	Unknown
Lot Number:	Unknown
Grave Marker(s):	Headstone
Other Marker(s):	
_	
-	

FRONT BACK

Thankful N.
Daughter of Jonathan &
Saphronia Flanders
Died
Sept. 12, 1842
Age 20

Additional Information Source(s)



Cooper Cemetery Stagecoach Road, Sunapee

Approximate Grave Location Signified by "X"

[House]

GARDNER, Christopher



Owner of Record: Unknown

Lot Number: Unknown

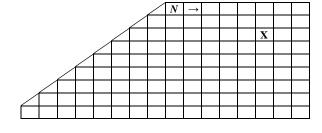
Grave Marker(s): Headstone

Other Marker(s): Revolutionary war flag holder

FRONT BACK

Christopher Gardner
NH MIL
REV WAR

Additional Information Source(s)



Cooper Cemetery Stagecoach Road, Sunapee

Approximate Grave Location Signified by "X"

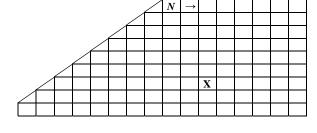
[House]

对蒙	
16 × 10	
ADJE UA	
 4	

Owner of Record:	Unknown
Lot Number:	Unknown
Grave Marker(s):	Headstone
Other Marker(s):	

Lydia
Wife of
Caleb Hackett
Died
Mar. 7, 1843
Age 43

Additional Information Source(s)



Cooper Cemetery Stagecoach Road, Sunapee

Approximate Grave Location Signified by "X"

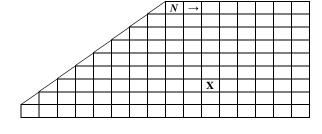
[House]

EULE Val	
11-11-76 (g	
010	1200

Owner of Record: Lot Number:	Unknown Unknown
Grave Marker(s):	Headstone
Other Marker(s):	
•	

Ruth R.
Daughter of
Caleb & Lydia
Hackett
Died
Nov. 26, 1849
Age 28

Additional Information Source(s)



Cooper Cemetery Stagecoach Road, Sunapee

Approximate Grave Location Signified by "X"

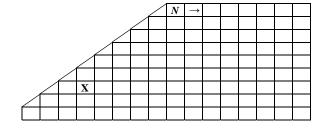
[House]

oute / OSES HILL OFFI OFFI OFFI OFFI OFFI OFFI OFFI O

Owner of Record:	Unknown
Lot Number:	Unknown
Grave Marker(s):	Headstone
Other Marker(s):	

FRONT	BACK
Mary Wife of Moses Hill Died Mar. 16, 1849 Age 86	BACK
!	

Additional Information Source(s)



Cooper Cemetery Stagecoach Road, Sunapee

Approximate Grave Location Signified by "X"


[House]

			,
		T	1
	Art		
	10		
· "			
		med.	

Owner of Record:	Unknown
Lot Number:	Unknown
Grave Marker(s):	Headstone
Other Marker(s):	

Rebeccah
Wife of Scribner
Hunt died
April 2, 1827
Age 31 years

Additional Information Source(s)



Cooper Cemetery Stagecoach Road, Sunapee

Approximate Grave Location Signified by "X"

[House]

CAPT. JOHN P. KNO. LTG. OCT. IO. 1821 - SEPT. IS. 1910 ABBY S. HIS WILE. APR. IS. 1828 - MAR. 17, 1910	
KNOWLTO	

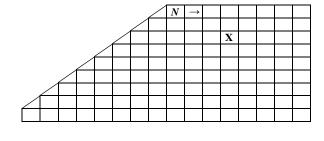
Owner of Record:	Unknown
Lot Number:	Unknown
Grave Marker(s):	Monument
Other Marker(s):	

FRONT BACK

Capt. John P. Knowlton
Oct. 10, 1821 – Sept. 18, 1910
Abby S. His wife
Apr. 16, 1826 – Mar. 17, 1904

Additional Information Source(s)

K
KNOWLTON written at top of marker
written at base of marker



[House]

Cooper Cemetery Stagecoach Road, Sunapee

Approximate Grave Location Signified by "X"

KNOWLTON, Betsey

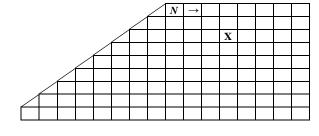


Owner of Record:	Unknown
Lot Number:	Unknown
Grave Marker(s):	Headstone
Other Marker(s):	

FRONT BACK

Betsey Pike
Wife of
Samuel Knowlton
Died
Aug. 28, 1881
Age 93 years 11 months 17 days

Additional Information Source(s)



Cooper Cemetery Stagecoach Road, Sunapee

Approximate Grave Location Signified by "X"

[House]



Owner of Record:
Lot Number:
Grave Marker(s):

Other Marker(s):

Unknown

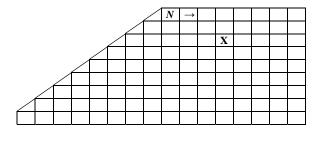
Memorial, dual

FRONT BACK

Charles A. Knowlton Meroa D. Cobleigh
Nov. 21, 1846 His wife
Jan. 6, 1925 Dec. 6, 1850
Nov. 30, 1916

"Live & let live" "at rest"

Additional Information Source(s)



Cooper Cemetery Stagecoach Road, Sunapee

Approximate Grave Location Signified by "X"

[House]

KNOWLTON, Dennis G.

		(4)		3
	1.5%	2		
Carlo Carlo	THE UNIT			
			ten of	
(L		12	The State	
			ALC:	
	2.51	N AV I TI	100.01	99

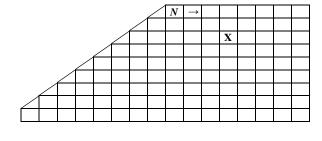
Owner of Record:	Unknown
Lot Number:	Unknown
Grave Marker(s):	Memorial, dual
Other Marker(s):	
	·

FRONT BACK

Dennis G. Knowlton Elizabeth A.
Died Wife of
Apr. 11, 1894 Dennis G. Knowlton
Age 80 years Died Aug. 10, 1894
Age 81 years

Additional Information Source(s)

FATHER MOTHER Written at top of marker



[House]

Cooper Cemetery Stagecoach Road, Sunapee

Approximate Grave Location Signified by "X"

KNOWLTON, Elizabeth A.

					A.
	The state of		201		
	4			6.	
Vot.					- 11
	9 55 618	Vin VV			
			Mark Sales A	N. C.	

Owner of Record: Unknown
Lot Number: Unknown
Grave Marker(s): Memorial, dual
Other Marker(s):

FRONT BACK

Dennis G. Knowlton
Died Wife of
Apr. 11, 1894
Age 80 years
Died Aug. 10, 1894
Age 81 years


BACK

BACK

BACK

Additional Information Source(s)

FATHER MOTHER Written at top of marker



[House]

Cooper Cemetery Stagecoach Road, Sunapee

Approximate Grave Location Signified by "X"

KNOWLTON, Elizabeth C.



Owner of Record: Unknown

Lot Number: Unknown

Grave Marker(s): Monument

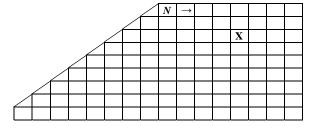
Other Marker(s): Foot (3) Ellen, Myra, Mother

FRONT BACK [west side] [east s

Moses F. Knowlton Died Nov. 9, 1854 Age 38 [east side]
Myra F.
Daughter of
Moses F. & Elizabeth C.
Knowlton
Died
Aug. 14, 1856
Age 14 months

Additional Information Source(s)

KNOWLTON Ellen A. Knowlton, 1847 – 1921 Elizabeth C. Bailey, wife of M.F. Knowlton, 1822 - 1913 Written at top of marker Written on south side of marker Written on north side of marker



Cooper Cemetery Stagecoach Road, Sunapee

Approximate Grave Location Signified by "X"

[House]

KNOWLTON, Ellen A.



Owner of Record: Unknown

Lot Number: Unknown

Grave Marker(s): Monument

Other Marker(s): Foot (3) Ellen, Myra, Mother

FRONT BACK

[west side]

Moses F. Knowlton Died Nov. 9, 1854 Age 38 [east side]
Myra F.
Daughter of
Moses F. & Elizabeth C.
Knowlton
Died
Aug. 14, 1856
Age 14 months

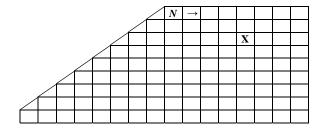
Additional Information Source(s)

KNOWLTON

Ellen A. Knowlton, 1847 – 1921

Elizabeth C. Bailey, wife of M.F. Knowlton, 1822 - 1913

Written at top of marker Written on south side of marker Written on north side of marker



Cooper Cemetery Stagecoach Road, Sunapee

Approximate Grave Location Signified by "X"

[House]

KNOWLTON, John P.

U. A. A.	
CAPT, JOHN P. KNOI. OUT, 10,1821 - SEPT, CABIO ABBY S. HIS WILE. APR. 15,1826 - MAR 17,190	
KNOWLTO	

Owner of Record: Unknown

Lot Number: Unknown

Grave Marker(s): Monument

Other Marker(s):

FRONT BACK

Capt. John P. Knowlton
Oct. 10, 1821 – Sept. 18, 1910
Abby S. His wife
Apr. 16, 1826 – Mar. 17, 1904

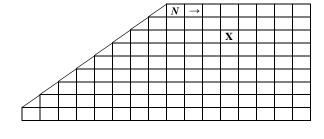
Additional Information

K

Written at top of marker

KNOWLTON

written at base of marker



[House]

Cooper Cemetery Stagecoach Road, Sunapee

Approximate Grave Location Signified by "X"

KNOWLTON, Meroa D.

THE SECTION AND ADDRESS.	MINISTER OF THE REAL PROPERTY.	
Shade a		
200		
-		1
STATE OF		
	30 (3)	
74 -77		
A MARINE		SOTO DESCRIPTION OF THE PARTY OF
The state of the s	A STATE OF THE STA	
		1 1 1 1 1 1 1 1 1 1 1 1 1 1 1 1 1 1 1
		100
The est		
1-25		
2		
		and the same
学过程		

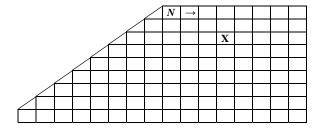
Owner of Record: Unknown
Lot Number: Unknown
Grave Marker(s): Memorial, dual

Other Marker(s):

Charles A. Knowlton Meroa D. Cobleigh
Nov. 21, 1846 His wife
Jan. 6, 1925 Dec. 6, 1850
Nov. 30, 1916

"Live & let live" "at rest"

Additional Information Source(s)



Cooper Cemetery Stagecoach Road, Sunapee

Approximate Grave Location Signified by "X"

[House]

KNOWLTON, Moses F.



Owner of Record: Unknown
Lot Number: Unknown
Grave Marker(s): Monument

Other Marker(s): Foot (3) Ellen, Myra, Mother

FRONT BACK

[west side]

Moses F. Knowlton Died Nov. 9, 1854 Age 38 [east side]
Myra F.
Daughter of
Moses F. & Elizabeth C.
Knowlton
Died
Aug. 14, 1856
Age 14 months

Additional Information Source(s)

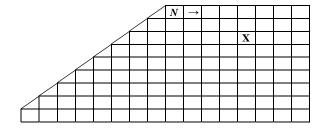
KNOWLTON

Ellen A. Knowlton, 1847 – 1921

Elizabeth C. Bailey, wife of M.F. Know

Elizabeth C. Bailey, wife of M.F. Knowlton, 1822 - 1913

Written at top of marker Written on south side of marker Written on north side of marker



Cooper Cemetery Stagecoach Road, Sunapee

Approximate Grave Location Signified by "X"

[House]

KNOWLTON, Myra F.



Owner of Record: Unknown
Lot Number: Unknown
Grave Marker(s): Monument

Other Marker(s): Foot (3) Ellen, Myra, Mother

FRONT BACK

[west side]

Moses F. Knowlton Died Nov. 9, 1854 Age 38 [east side]
Myra F.
Daughter of
Moses F. & Elizabeth C.
Knowlton
Died
Aug. 14, 1856
Age 14 months

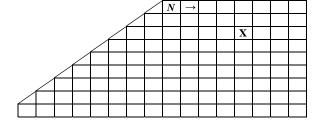
Additional Information Source(s)

KNOWLTON

Ellen A. Knowlton, 1847 – 1921

Elizabeth C. Bailey, wife of M.F. Knowlton, 1822 - 1913

Written at top of marker Written on south side of marker Written on north side of marker



Cooper Cemetery Stagecoach Road, Sunapee

Approximate Grave Location Signified by "X"

[House]

KNOWLTON, Samuel

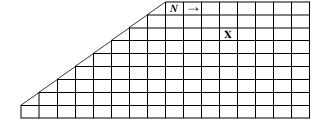
	M
A LOUIS TO	
SCH (* 18.18 P)	

Owner of Record:	Unknown
Lot Number:	Unknown
Grave Marker(s):	Headstone
Other Marker(s):	

FRONT BACK

Sam'l Knowlton Esq.
Died
Sept. 13, 1846
Age 55

Additional Information Source(s)



Cooper Cemetery Stagecoach Road, Sunapee

Approximate Grave Location Signified by "X"

[House]

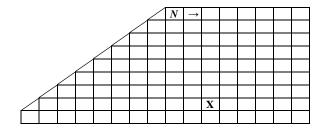
× 11	
	FICARNA AC
	La alterration
	LADD.
	SENT 21 STA

Owner of Record:	Unknown
Lot Number:	Unknown
Grave Marker(s):	Headstone
Other Marker(s):	

FRONT BACK

Joannah C.
Daughter of
Jeremiah & Nancy
Ladd
Died
Sept. 23, 1854
Age 19 years 8 months

Additional Information Source(s)



Cooper Cemetery Stagecoach Road, Sunapee

Approximate Grave Location Signified by "X"

[House]

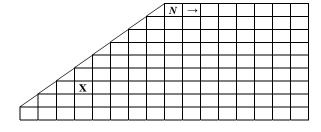
The state of the s	1000 m
MININE.	\$30,00m
Double	A STATE OF
	0
	Service of
	Į

Owner of Record:	Unknown
Lot Number:	Unknown
Grave Marker(s):	Headstone
Other Marker(s):	

FRONT BACK

Mary M.
wife of
Dennis Lear
Died
May 6, 1857
Age 30

Additional Information Source(s)



Cooper Cemetery Stagecoach Road, Sunapee

Approximate Grave Location Signified by "X"

[House]

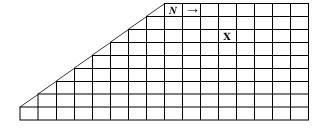
· 2000年7月1日 · 1000年11日 · 1000年11
THE REPORT OF THE PARTY OF THE PROPERTY OF THE PARTY OF T
ASSESSED A SECTION OF THE PROPERTY OF THE PROP
A SECOND CONTROL OF THE PROPERTY OF THE PROPER
A STATE OF THE PROPERTY OF THE
\$25 P. S.
A CONTRACTOR OF THE PERSON OF
THE PERSON NAMED IN COLUMN TWO IS NOT THE OWNER, THE PERSON NAMED IN COLUMN TWO IS NOT THE OWNER, THE PERSON NAMED IN COLUMN TO PERSON NAMED IN COLUMN TWO IS NOT THE PERSON NAMED IN COLUMN TO PERSON NAMED IN COLUMN TWO IS NOT THE PERSON NAMED IN COLUMN TO PERSON NAMED IN COLUMN TWO IS NOT THE PERSON NAMED IN COLUMN TO PERSON NAMED IN COLUMN TWO IS NOT THE PERSON NAMED IN COLUMN TO PERSON NAMED IN COLUMN TWO IS NOT THE PERSON NAMED IN COLUMN TO PERSON NAMED IN COLUMN TWO IS NOT THE PERSON NAMED IN COLUMN TO PERSON NAMED IN COLUMN TWO IS NOT THE PERSON NAMED IN COLUMN TO PERSON NAMED IN COLUMN TWO IS NOT THE PERSON NAMED IN COLUMN TRANSPORT NAMED IN COLUMN TWO IS NOT THE PERSON NAMED IN COLUMN TRANSPORT NAMED IN COLUMN TWO IS NOT THE PERSON NAMED IN COLUMN TRANSPORT NAMED IN COLUMN TWO IS NOT THE PERSON NAMED IN COLUMN TRANSPORT NAMED IN COLUMN TWO IS NOT THE PERSON NAMED IN COLUMN TRANSPORT NAMED IN COLUMN TWO IS NOT THE PERSON NAMED IN COLUMN TRANSPORT NAMED IN COLU
THE PERSON NAMED IN COLUMN TWO IS NOT THE OWNER, THE PERSON NAMED IN COLUMN TWO IS NOT THE OWNER, THE PERSON NAMED IN COLUMN TO SECURE AND ADDRESS OF THE OWNER, THE PERSON NAMED IN COLUMN TO SECURE AND ADDRESS OF THE OWNER, THE PERSON NAMED IN COLUMN TO SECURE AND ADDRESS OF THE OWNER, THE PERSON NAMED IN COLUMN TO SECURE AND ADDRESS OF THE OWNER, TH
\$15455 U.S. 1-1_00000000000000000000000000000000000
CONTROL OF THE STREET STATE OF THE STATE
A SECTION OF THE PROPERTY OF T
SECURITY OF THE PROPERTY OF TH
PARTIES CONTRACTOR STATE OF THE PARTIES OF THE PART
\$2.450,000 \$2.50 TABLE \$1.00 \$
THE RESERVE AND ADDRESS OF THE PARTY OF THE
CACCO MICHIGAN STREET,
(1) 人 100 人名英格兰 (1) (1) (1) (1) (1) (1) (1) (1) (1) (1)
A CONTROL OF THE PROPERTY OF T
See 14. August 19. Aug
是一个一个人的一个人的一个人的一个人的一个人的一个人的一个人的一个人的一个人的一个
是是一个时间,这个人们是一个一个一个一个一个一个一个一个一个一个一个一个一个一个一个一个一个一个一个

Owner of Record:	Unknown
Lot Number:	Unknown
Grave Marker(s):	Headstone
Other Marker(s):	

FRONT BACK

Betsey Pike
Wife of
Samuel Knowlton
Died
Aug. 28, 1881
Age 93 years 11 months 17 days

Additional Information Source(s)



[House]

Cooper Cemetery Stagecoach Road, Sunapee

Approximate Grave Location Signified by "X"

ROBINSON, Betsey

CONTRACTOR AND THE PARTY OF THE	AND DESCRIPTION OF THE PROPERTY OF THE PROPERT
第	The state of the s
Name and Address of the Party o	THE RESERVE THE PROPERTY OF TH
CONTRACTOR OF THE PARTY OF THE	MARKET STATES OF THE STATES OF
THE RESIDENCE OF THE PARTY OF T	CONTRACTOR OF THE PROPERTY OF
HR23922004-248	MARKET SEC. 18 (1980) 10 (
CHARLEST MET HE BE	The second secon
RESIDENCE TO BE	
HARPOR HOUSE, No. 16 at 188	
Boards 2000 - Hell	
PRODUCTION AND STREET	WILLIAM ROBINSON
PRODUCTION CONTRACTOR	
CONTRACTOR OF THE	SORN JULY 21.1782.
THE PERSON NAMED IN COLUMN	
STATES AND THE	DIED SEPT. 23,1859. 1014
PARTICIPATE PROPERTY OF ALL	£77.
ENGINEER STREET, STREET	
THE RESERVE OF THE PERSON OF T	Control of the second s
SECTION STATES AND ADDRESS OF THE	BETSEY
SIMPS COMPANIE (MI	
C. S. S. SECTION	TO SHEET WITE CONTROL OF THE PARTY OF THE PA
OA-USE THE RANGE	BONG APRIL 14 17R2
8-70-36-76-76	DIED MARCH 4-1824. 4
Company of the Control	6.4
200 Land 20	
Acres and the second	(1) (1) (1) (1) (1) (1) (1) (1) (1) (1)
The second second	
THE PERSON NAMED IN	
CONTRACTOR OF THE PARTY OF THE	400 mm (100 mm (100 mm)
Charles In the Control	
22-07 TOT 10-10-10-10-10-10-10-10-10-10-10-10-10-1	
Committee Anna Committee	THE RESIDENCE OF STREET
Mark Allendary Control	
200000000000000000000000000000000000000	The second secon
A TOTAL OF THE STREET	
	Charles and the state of the st
THE RESERVE	
20 20 1997	TO SECURE OF SEC
Marie Control	CONTRACTOR OF THE PARTY OF THE
Sec. 11.49	14-18

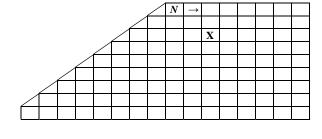
Owner of Record:	Unknown
Lot Number:	Unknown
Grave Marker(s):	Monument
Other Marker(s):	
•	

FRONT BACK

William Robinson
Born July 21, 1782
Died Sept. 23, 1859
Age 77
Betsey
His wife
Born April 14, 1783
Died March 4, 1824
Age 41

Additional Information Source(s)

ROBINSON written at base of marker



Cooper Cemetery Stagecoach Road, Sunapee

Approximate Grave Location Signified by "X"

[House]

ROBINSON, William

主义		
	WILLIAM ROBINSON SORN JULY 21.1982. DIEO SEPT. 23,1859.	V
	BETSEY	
45	BOND APRIL 14.1782, DIEO MARCH 4.1824.	
4	RUBINSON	1
		1


Owner of Record:	Unknown
Lot Number:	Unknown
Grave Marker(s):	Monument
Other Marker(s):	
•	

FRONT BACK

William Robinson
Born July 21, 1782
Died Sept. 23, 1859
Age 77
Betsey
His wife
Born April 14, 1783
Died March 4, 1824
Age 41

Additional Information Source(s)

ROBINSON written at base of marker



Cooper Cemetery Stagecoach Road, Sunapee

Approximate Grave Location Signified by "X"

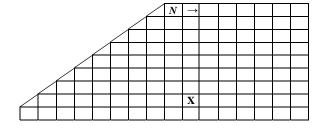
[House]

	-
THE RESERVE THE PARTY OF THE PA	医图 平 题
第二次企業的,議就可能要	
。 一直 可 可 可 可 可 可 可 可 可 可 可 可 可	
图第二型 图 图 图 图 图 图 图 图 图 图 图 图 图 图 图 图 图 图 图	23
THE STEEL OF THE STEEL OF	V
	1
	1
SANS HEADING SANS	
2 To 10 To 1	1
CALL STATE OF THE	
102	
	A 100
	100
	APPENDED TO
The same of the sa	
THE RESERVE OF THE PARTY OF THE	- 35 49

Owner of Record:	Unknown
Lot Number:	Unknown
Grave Marker(s):	Headstone
Other Marker(s):	
	<u>. </u>

Betsey Young
Wife of
Samuel Sischo
Died
Feb. 26, 1845
Age 62 years

Additional Information Source(s)



Cooper Cemetery Stagecoach Road, Sunapee

Approximate Grave Location Signified by "X"

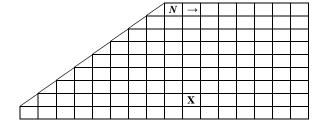
[House]

7.4.	2	
	100	

Owner of Record:	Unknown
Lot Number:	Unknown
Grave Marker(s):	Headstone
Other Marker(s):	
•	·

Samuel Sischo
Died
Apr. 21 1871
Age 87

Additional Information Source(s)



Cooper Cemetery Stagecoach Road, Sunapee

Approximate Grave Location Signified by "X"

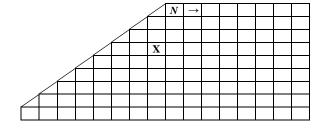
[House]

1 V V I	

Owner of Record:	Unknown
Lot Number:	Unknown
Grave Marker(s):	Headstone
Other Marker(s):	

Anna
Wife of
John Young
Died Dec. 8, 1820
Age 23 years

Additional Information Source(s)



Cooper Cemetery Stagecoach Road, Sunapee

Approximate Grave Location Signified by "X"

[House]

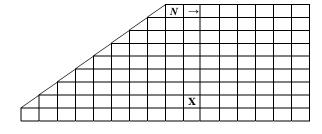
1	200
Section of the Party of the Par	1
	周
	6
	225
	2
《二》:自由《新史·日本》(1911):	7
TO SEE SEE SEE SEE	1
Company of the Compan	25
公司等。2018年2月1日 1日 1	
MET TO SELECT TO	92
10 10 10 10 10 10 10 10 10 10 10 10 10 1	
如果是一个人的一个人的。	
	23
	100
	20
	de
	70
	3

Owner of Record:	Unknown
Lot Number:	Unknown
Grave Marker(s):	Headstone
Other Marker(s):	

FRONT BACK

Betsey Young
Wife of
Samuel Sischo
Died
Feb. 26, 1845
Age 62 years

Additional Information Source(s)



Cooper Cemetery Stagecoach Road, Sunapee

Approximate Grave Location Signified by "X"

[House]

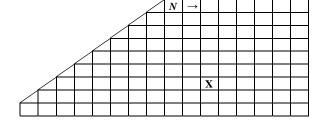


Owner of Record:	Unknown
Lot Number:	Unknown
Grave Marker(s):	Headstone
Other Marker(s):	

Charles Alonzo
Son of Esek & Harriet
Young
Died Aug. 23,
1847
Age 1 year 9 months

Additional Information Source(s)

Illegible 2-line verse Beneath age on marker



Cooper Cemetery Stagecoach Road, Sunapee

Approximate Grave Location Signified by "X"

[House]

Owner of Record:	Unknown
Lot Number:	Unknown
Grave Marker(s):	Headstone
Other Marker(s):	

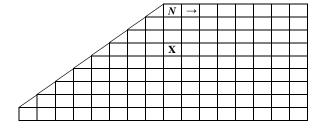
FRONT	BACK
Cornelius Young Died July 3, 1808 Age 49	

Additional Information

Source(s)

"I have fought a good fight I have Finished my course, I have kept alive Faith henceforth there is laid up for Me a grove of righteousness"

Verse written beneath age on marker



Cooper Cemetery Stagecoach Road, Sunapee

Approximate Grave Location Signified by "X"

[House]

FATHER
CORNELIUS B SON OF ONE BARNEYQUNG
BCRN DEC. 2. (820. DIED JAN. 25, 1896.
(MITTING)
No.

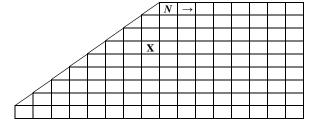
Owner of Record:	Unknown
Lot Number:	Unknown
Grave Marker(s):	Memorial
Other Marker(s):	

FRONT BACK

Cornelius B.
Son of
John & Anne Young
Born
Dec. 2, 1820
Died
Jan. 26, 1896

Additional Information Source(s)

FATHER
YOUNG Written on top of marker
Written at base of marker



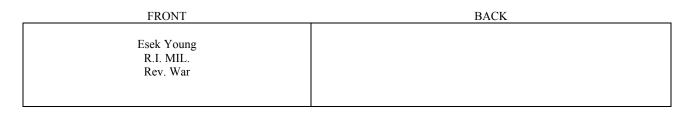
Cooper Cemetery Stagecoach Road, Sunapee

Approximate Grave Location Signified by "X"

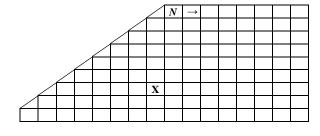
[House]



Owner of Record:	Unknown
Lot Number:	Unknown
Grave Marker(s):	Headstone
Other Marker(s):	"Veteran" spike – at marker base
•	



Additional Information Source(s)



Cooper Cemetery Stagecoach Road, Sunapee

Approximate Grave Location Signified by "X"

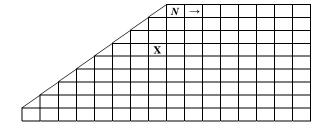
[House]



Owner of Record:	Unknown
Lot Number:	Unknown
Grave Marker(s):	Headstone
Other Marker(s):	

FRONT	BACK
Jane E. Wife of John Young 2 nd Died July 9, 1869 Age 69	

Additional Information Source(s)



Cooper Cemetery Stagecoach Road, Sunapee

Approximate Grave Location Signified by "X"

[House]

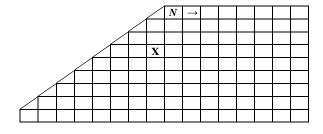
	de de	47
No. of		
.		
1		*

Owner of Record:	Unknown
Lot Number:	Unknown
Grave Marker(s):	Headstone
Other Marker(s):	
•	

FRONT BACK

John Young 2nd
Died
May 29, 1859
Age 70

Additional Information Source(s)



Cooper Cemetery Stagecoach Road, Sunapee

Approximate Grave Location Signified by "X"

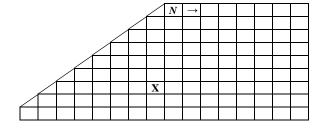
[House]

	I de le la
	300
720	
A STATE OF	

Owner of Record:	Unknown
Lot Number:	Unknown
Grave Marker(s):	Headstone
Other Marker(s):	

Lydia
Wife of
Esek Young
Died Sept. 27, 1827
Age 67 years

Additional Information Source(s)



Cooper Cemetery Stagecoach Road, Sunapee

Approximate Grave Location Signified by "X"

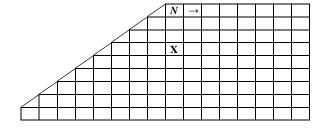
[House]

9	
1	1 1

Owner of Record:	Unknown
Lot Number:	Unknown
Grave Marker(s):	Headstone
Other Marker(s):	

Sarah Young
Died
March 29, 1832
Age 39

Additional Information Source(s)



Cooper Cemetery Stagecoach Road, Sunapee

Approximate Grave Location Signified by "X"

[House]

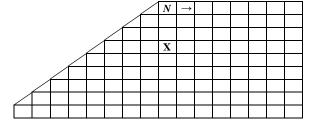
1	To the same
16-5	

Owner of Record:	Unknown
Lot Number:	Unknown
Grave Marker(s):	Headstone
Other Marker(s):	

Sarah
Wife of
Cornelius Young
Died Dec. 20, 1821
Age 67 years

Additional Information Source(s)

"O death where is thy sting O grave where is thy victorys" Verse written beneath age on marker



Cooper Cemetery Stagecoach Road, Sunapee

Approximate Grave Location Signified by "X"

[House]