#### **COLBY CEMETERY**

#### Introductory Notes

WHO:

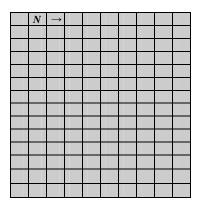
This grouping covers those individuals whose names are recorded, from grave markers, prior transcription efforts or town records, as being buried in the Colby Cemetery in Sunapee.

• Information is presented alphabetically, by last name, and entries include both married and maiden names, if known.

WHAT:

Each entry includes a picture, cemetery chart, inscriptions for all known marker types (memorial, locational, corner, etc), and any additional information available from town or gravesite records.

WHERE: Entries are provided for current markers in the shaded section shown.



Colby Cemetery Stagecoach Road, Sunapee

Stagecoach Road

WHEN: Information is current as of 7 July 2007.

WHY: This work is presented to the town of Sunapee, NH for the benefit of genealogists and others seeking detailed information regarding Sunapee burials at this location.

NOTE:

The following individuals are identified within Sunapee Cemetery Transcriptions by Ethel Norris as buried within this cemetery. Neither markers nor locational information have been found regarding these burials and, as a result, an entry for these individuals is **not** included in this grouping.

Researchers are urged to review the transcription information recorded by both Ethel Norris (ca. 1918, with additional genealogical information) and Joseph Hill (1989) also available at the Abbott Library, Sunapee.

- Batchelder, Jonathan C., son of Daniel and Lucinda Batchelder, died April 6, 1849, age 4 months
- Chase, John, died July 4, 1841, age 72 years
- Rogers, Sally, wife of Samuel, died July 26, 1825, age 63 years

Karl R. Jonas Sunapee, NH 7 July, 2007

# BACHELDER, Asa K.

The second secon	60
	2
	9
A PROPERTY OF THE PROPERTY OF	g.
6.0	8
	4
	ä
	ä
	ä
	Ē.
SON 85	3
Mercyality Lamender A	ğ
	ě.
THE RATCHER PER	ā
DEIG	g
Wind 12 12 12 12 12 12 12 12 12 12 12 12 12	ā
A	ä
004 at 1	ă
	Ŋ.
	ă
	ä
A STATE OF THE PARTY OF THE PAR	ē
The state of the s	ð
到15000000000000000000000000000000000000	ä
	ā

Owner of Record:	Unknown
Lot Number:	Unknown
Grave Marker(s):	Headstone
Other Marker(s):	

FRONT	BACK
Asa K. Son of Daniel & Lucinda Batchelder Died Oct. 17, 1862 Age 33	DACK

Additional Information Source(s)

N	$\rightarrow$				
				$\mathbf{X}$	

Colby Cemetery Stagecoach Road, Sunapee

Approximate Grave Location Signified by "X"

#### **BATCHELDER**, Elam

(A) 不可能。 (A)	COST TOTAL
The second second	200
<b>建筑,是是他们的</b>	Shipped.
A STATE OF THE STA	
	UEST 1
	46.0
	200
	A SO
The second of the second	
200	13
	THE STATE OF
	N
the bubles died	6.0
	No.
	1000
	188
	No. of Ass
and the second	BLAS.
A STATE OF THE STA	100
	Sec. A
公司的发展中华之前1000000000000000000000000000000000000	SAL CAR

Owner of Record:	Unknown
Lot Number:	Unknown
Grave Marker(s):	Headstone
Other Marker(s):	
	•

Elam, son of
Daniel &
Lucinda Batc
helder, died
Nov. 19, 1825
Age 11 years
& 6 months

Additional Information Source(s)

N	$\rightarrow$				
					X

Colby Cemetery Stagecoach Road, Sunapee

Approximate Grave Location Signified by "X"

# BATCHELDER, Lucinda A.

			Model	183
in.	Control of	SIN		
	LUCI	-70-2		
	ic			
10000	) contain	Sec.	kerii.	
	-	X .		
.3		-3		
- 53	THE REAL PROPERTY.	A STATE OF	1	

Owner of Record:	Unknown
Lot Number:	Unknown
Grave Marker(s):	Headstone
Other Marker(s):	
Grave Marker(s):	

FRONT	BACK
Lucinda A. Wife of Daniel Batchelder Died Aug. 1, 1836 Age 47	BACK

Additional Information Source(s)

I	N	1				
I						
Γ						
Ĺ				X		
ſ						
ſ						
ſ						
ſ						
ſ						
ſ						
ſ						
Ī						
İ						
1	ı				ı	

Colby Cemetery Stagecoach Road, Sunapee

Approximate Grave Location Signified by "X"

# **BATCHELDER**, Mahitable



Owner of Record:	Unknown
Lot Number:	Unknown
Grave Marker(s):	Headstone
Other Marker(s):	

FRONT	BACK
Mahitable Batchelder Died Feb. 14, 1832 Age 73	

Additional Information Source(s)

N	$\rightarrow$				
			X		

Colby Cemetery Stagecoach Road, Sunapee

Approximate Grave Location Signified by "X"

# **BATCHELDER**, Mary

Some and the second
T. St. Ch. Company
ALTERNATION OF THE STREET
。 · · · · · · · · · · · · · · · · · · ·
12.4
"是我们的","是你是我们的"。
Contracts Assessed
The plant part of the

Owner of Record:	Unknown				
Lot Number:	Unknown				
Grave Marker(s):	Headstone				
Other Marker(s):					
•					

FRONT	BACK
Mary Wife of Zachariah Batchelder Died	BACK
Apr. 25, 1847 Age 77	

Additional Information Source(s)

N	$\rightarrow$				
			X		

Colby Cemetery Stagecoach Road, Sunapee

Approximate Grave Location Signified by "X"

# **BATCHELDER**, Zachariah

57672 23575 (234225	THE RELEASE DESCRIPTION
	NUMBER OF STREET
	Committee of the second
	Marine - 199
The second second	
	W. W. Balley of St.
	10 to
12.4	DO COS MANDE
100000000000000000000000000000000000000	- 100 m
	四十二〇八三十八四百
经原则 全 原现	ALC: NO PARTY AND THE PARTY AN
	D D Same
D. A.	
COLUMN COLUMN	
93519	2000年2000年2000年2000年200日
<b>19</b>	88
72.33	
	200
The second section	Marine Commercial Comm
STATE OF THE PROPERTY AND ADDRESS OF THE	STATE OF THE PARTY

Owner of Record:	Unknown
Lot Number:	Unknown
Grave Marker(s):	Headstone
Other Marker(s):	

FRONT	BACK
Zachariah Batchelder Died Oct. 1, 1850 Age 88	

Additional Information Source(s)

	N	$\rightarrow$				
				X		

Colby Cemetery Stagecoach Road, Sunapee

Approximate Grave Location Signified by "X"

# **BATCHELOR**, Sylvester

A W. S. Co., Company of the Printer of the Parish Street, Co., San Street,
The second secon
STATE OF THE STATE
one of Bantol. get
A Lacinda
The Martehology attent
March 6, rs t-0.
La Suprana
The state of the s
是 是 是 是 是 是 是 是 是 是 是 是 是 是 是 是 是 是 是
AND DESCRIPTION OF THE PARTY OF

Owner of Record:	Unknown
Lot Number:	Unknown
Grave Marker(s):	Headstone
Other Marker(s):	

FRONT	BACK
Sylvester Son of Daniel & Lucinda Batchelor died March 6, 1840 Age 5 years	BACK

Additional Information Source(s)

	N	$\rightarrow$							
							X		
1		ı	ı	ı	ı	ı	ı	ı	1

Colby Cemetery Stagecoach Road, Sunapee

Approximate Grave Location Signified by "X"

# **BACHELOR**, Zachariah

. (C)	
	-
To approximately	

Owner of Record:	Unknown
Lot Number:	Unknown
Grave Marker(s):	Headstone
Other Marker(s):	
	<u>.                                      </u>

FRONT	BACK
Zachariah Batchelor Died March 5, 1841 Age 25	

Additional Information Source(s)

N	$\rightarrow$				
				X	

Colby Cemetery Stagecoach Road, Sunapee

Approximate Grave Location Signified by "X"

	200000
	200
	200
The state of the s	
CONTRACTOR OF THE PROPERTY OF THE PARTY OF T	1000
	E SHEET
	1000
Salar Sa	5000
是一个一个一个一个一个一个一个一个一个一个一个一个一个一个一个一个一个一个一个	1000
<b>建筑</b> 经产品支撑条件 中	100
	40 M
是一个人,也是一个人。 第一个人,是一个人,一个人,一个人,一个人,一个人,一个人,一个人,一个人,一个人,一个人,	3333
DESCRIPTION OF THE PROPERTY OF	
	200
	1000
	8432
	P.S.
	Sec.
West of the state	1924
A STATE OF THE PARTY OF THE PAR	10033

Owner of Record:	Unknown
Lot Number:	Unknown
Grave Marker(s):	Headstone
Other Marker(s):	

FRONT	BACK
FRONT  Alvan Chase Son of John & Elizabeth Chase Died June 7, 1834 Age 27	BACK

	N	1				
			X			
T						

Colby Cemetery Stagecoach Road, Sunapee

Approximate Grave Location Signified by "X"

\$5475 LLX 4-427 12:324	AND SHOWN IN		
201 201 201 00 00 LLD 10 10			STATE OF THE PARTY OF
ETTERNOLISM STEEL ST	Section 1	5.000000000	Indicate Co.
PRODUCE STATE OF THE PROPERTY		The second	
0.45.9577.00090909090	40000000	750000000	EGG. IN
March of Control of Control of Control	CONTROL (1970)	120000000000000000000000000000000000000	UNIX 2000
SERVICE STORY OF THE PARTY OF T		0.000	STATE OF
MACHINE SERVICE COMMERCE OF A		Supple Color	2002000
STORY THE PROPERTY OF THE PARTY		BENED 2-200	33656
9 990 1 8863		Red Services	NE GARRIE
CONTRACTOR OF THE STREET, STRE			2500
AND PURCOS AND THE RESIDENCE		CERTAIN.	40000
CONTRACTOR OF THE PARTY OF THE		50507A-	_00000
APPENDIX SULF			1000000
NAME OF TAXABLE PARTY.	DESCRIPTION OF THE PARTY.		SEA CORCA
SC2025 - E0030803945	200 mg 100 mg		0.000000
SOURCE PROBLEMS SERVED	THE WOOD WITH	Alter Burney Arts	B0020388
	U002234025TBH	100000000	Black Street
	75 20 Sept.	ST. 15 C. 15	SECTION S
Control of the State of the Sta	经 医内侧定性 经	ELLER STORY	100 PM
NAME OF THE OWNER, WHEN		TO PROPERTY.	1000000
Control of the Contro	Market Street	AND ALSO	1000000
A CONTRACTOR BUILDINGS		The same house	
AND RESERVED TO SERVED TO		100 TO 100 T	MESS - 300
55.320 C 550	100 PH A 100 PH 100		\$500 ASS
152347 (c. 2240) TO THE RESIDENCE OF		\$60 CO CO CO	SE 800022
MODEL TO THE CONTRACT OF THE C			
THE RESIDENCE OF THE PARTY OF T		1000年 127日	0.363
MAN AND AND SHOULD SHOU		25 / AT 6 3	500000
SASSESSED TO COLUMN TO STUDY FROM THE			
ACCUSE OF THE STATE OF THE STAT		BARRY THE RES	Military.
Charles Cont.			20000
CHECK SERVICE SAME	SECURITY STATES	The state of the s	
			010000000
CONTRACTOR OF STREET			
STATE OF THE PARTY OF THE PARTY.			I MARKETA
Section 1 Committee State			20000000
STATE OF STA			1000000
11 3 N 2 N 2 N 2 N 2 N 2 N 2 N 2 N 2 N 2 N			100 T.S.
			30020.05
Swan Protests			
INCASES OF THE PARTY OF THE PAR	The same of the sa		ಯೀಕ್ಷನ್ನಡ
	10 A 10 A		Vincino.

Owner of Record:	Unknown
Lot Number:	Unknown
Grave Marker(s):	Headstone
Other Marker(s):	

FRONT	BACK
Betsey Daut. Of John & Elizabeth Chase died Oct. 31, 1813 Age 19 years	

Additional Information

"...[illegible]...

As you are now so once was I

As I am now you soon will be

Prepare for death to follow me"

	N	$\rightarrow$				
		X				
i						

Colby Cemetery Stagecoach Road, Sunapee

Approximate Grave Location Signified by "X"

The same of the sa
Supering the second second
Committee of the Commit
<b>电影</b>
The second secon
3. 10 10 10 10 10 10 10 10 10 10 10 10 10
<b>美国的</b>
AND STATE OF THE PERSON OF THE
3
A STATE OF THE PARTY OF THE PAR
A SALES SALES AND A SALES ASSESSED TO THE SALES ASSESSED.
THE RESERVE OF THE PERSON OF T
THE PARTY OF THE P
<b>《大学》</b>

Owner of Record:	Unknown
Lot Number:	Unknown
Grave Marker(s):	Headstone
Other Marker(s):	

FRONT	BACK
Elizabeth Wife of John Chase Died Mar. 13, 1851 Age 80	

N	$\rightarrow$				
	X				

Colby Cemetery Stagecoach Road, Sunapee

Approximate Grave Location Signified by "X"

	100	
	3 44 E E	
Trade of		
	Sec. 1	

Owner of Record:	Unknown
Lot Number:	Unknown
Grave Marker(s):	Headstone
Other Marker(s):	

FRONT	BACK
John Chase Died April 2, 1851 Age 85	

N	1				
X					

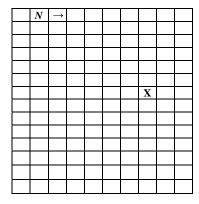
Colby Cemetery Stagecoach Road, Sunapee

Approximate Grave Location Signified by "X"

STREET STREET, MICH. STREET, S
CONTRACTOR OF THE PARTY OF THE
THE RESIDENCE OF THE PROPERTY
THE RESERVE OF THE PERSON OF T
The second of th
是是一个一个一个一个一个一个一个一个一个一个一个一个一个一个一个一个一个一个一
A STATE OF THE PARTY OF THE PAR
- CONTRACTOR OF THE PROPERTY O
TO THE RESIDENCE OF THE PARTY O
AND ASSESSMENT OF THE PROPERTY
MARKET PARTIES AND THE PROPERTY OF THE PROPERT
THE RESIDENCE OF THE PROPERTY OF THE PARTY O
·二字772 · 20年间的 · 10年间
A PURINNATE OF
是一个一个一个一个一个一个一个一个一个一个一个一个一个一个一个一个一个一个一个
THE RESIDENCE OF THE PARTY OF T
wile at
在在1000年120日 · · · · · · · · · · · · · · · · · · ·
THE OUT OF THE SECOND
是是是是在100mm的。
PARTIES AND ASSESSMENT OF THE PARTIE
A DEBUT
多种产品的产品。
STATE OF THE PROPERTY OF THE P
25 to 0 die 13, 215 (6)
Control of the contro
THE RESERVE OF THE PROPERTY OF
E. 53.
AND THE RESERVE OF THE PARTY OF
the contract of the contract o
(1975年) 20 年 1 日本 1
是一个一个一个一个一个一个一个一个一个一个一个一个一个一个一个一个一个一个一个
STATE OF THE PROPERTY OF THE PARTY OF THE PA
TO COMPANY OF THE PROPERTY OF

Owner of Record:	Unknown
Lot Number:	Unknown
Grave Marker(s):	Headstone
Other Marker(s):	

FRONT	BACK
Hannah Wife of John Cutts Died	BACK
Oct. 13, 1846 Age 53	



Colby Cemetery Stagecoach Road, Sunapee

Approximate Grave Location Signified by "X"



Owner of Record:	Unknown
Lot Number:	Unknown
Grave Marker(s):	Headstone
Other Marker(s):	

FRONT	BACK
John Cutts Died Jan 11, 1871 Age 77	

N	$\rightarrow$				
			X		

Colby Cemetery Stagecoach Road, Sunapee

Approximate Grave Location Signified by "X"

DESCRIPTION OF THE PROPERTY OF	Television III
CONTROL BOOK CONTROL C	200
	200
AND THE STATE OF T	-3016
PEND CONTRACTOR OF THE PEND OF	200
AND THE RESIDENCE OF THE PARTY	933
CONTROL OF THE PROPERTY OF THE	20E2
SATISFEE SUNT ASSESSMENT OF THE PARTY OF THE	200
	124
CASE TO CASE AND PROPERTY OF THE PROPERTY OF T	200
THE REPORT OF THE PROPERTY OF THE PARTY OF T	500
2000年2月1日 - 1757 - 1858 -	252
2. 18.50 Land To Bergman Bergman Bergman Land Land Bergman	333
STATE OF THE PROPERTY OF THE P	336
SECTION OF THE PROPERTY OF THE	200
	254
(1) (1) (1) (1) (1) (1) (1) (1) (1) (1)	100
	20.5
PARTY COLUMN TO THE PARTY	202
2000年 - 新加州 - 1000 - 1	888
	200
	200
	200
	200
	98
2. 大大大大大大型 (1. 18 18 18 18 18 18 18 18 18 18 18 18 18	
THE RESIDENCE OF THE PARTY OF T	200
CONTROL OF THE PARTY OF THE PAR	200
	660
	887
	NAME OF
	200
	200
The state of the s	82,68
A SECTION OF SECTION AND ASSESSMENT OF SECTION ASSESSMENT	253
Control of the Contro	600
STATE OF THE PARTY	G.

Owner of Record:	Unknown
Lot Number:	Unknown
Grave Marker(s):	Headstone
Other Marker(s):	
	<u>-                                    </u>

In
Memory of
Mrs. Mehitable
Consort of Mr. James
M. Dane who died
March 4, 1823
In the 24<sup>th</sup>
Year of her
Age

Additional Information Source(s)

N	$\rightarrow$				
		X			

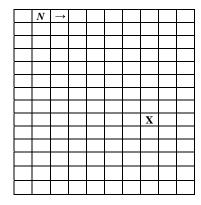
Colby Cemetery Stagecoach Road, Sunapee

Approximate Grave Location Signified by "X"

	5925
A STATE OF THE STA	333
	33
ACCUPATION OF THE PROPERTY OF	183
Marie San Land Street Street	92.5
<b>建建筑 影響 第二次形式 3000000 3</b>	300
REPORT OF THE PARTY OF THE PART	Shiel
	935
	353
能图形。	\$500
	1
2. 15. 14. 10. 10. 10. 10. 10. 10. 10. 10. 10. 10	
	33
The state of the state of	3000
	223
<b>为</b> 是是第一个人,但是一个人的,	NAME OF
	100
1401.12.15639	17.34
	1
ACTION AND ADDRESS OF	1
	100
	1

Owner of Record:	Unknown
Lot Number:	Unknown
Grave Marker(s):	Headstone
Other Marker(s):	

FRONT	BACK
Elizabeth Wife of Mark Dodge Died Oct. 12, 1839 Age 45	
Age 45	



Colby Cemetery Stagecoach Road, Sunapee

Approximate Grave Location Signified by "X"

STATE OF THE STATE OF		A THE STREET
		A CONTRACTOR
		STATE OF THE PARTY OF
Table 19	PRO-	STORE AND AND
Section 5		
	* ST	
	n'er	
	1	
760	e. In a	(8.60)
1		
<b>43</b>	F 5	
		Company of the
MESTER AND ADDRESS OF THE PERSON ADDRESS OF THE PERSON AND ADDRESS OF THE PERSON AND ADDRESS OF	ALL MAN	La Constitution
A CONTRACTOR OF THE PARTY OF TH	1.15	100

Owner of Record:	Unknown
Lot Number:	Unknown
Grave Marker(s):	Headstone
Other Marker(s):	

	FRONT
	Mark Dodge Died Nov. 15, 1849 Age 57
 )	Nov. 15, 1849 Age 57

Additional Information	Source(s)

N	$\rightarrow$				
			X		
 1					

Colby Cemetery Stagecoach Road, Sunapee

Approximate Grave Location Signified by "X"

Stagecoach Road



Owner of Record: Unknown

Lot Number: Unknown

Grave Marker(s): Headstone

Other Marker(s): SAR flag holder 1775

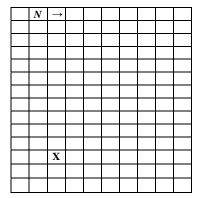
FRONT BACK

In memory of Capt.
Joshua Gage & Mrs. Jane
His wife. He died
Dec. 21, 1811 in his
63<sup>rd</sup> year, & she died
April 5, 1812 in her
64<sup>th</sup> year.

Additional Information Source(s)

"Precious in the sight of the Lord is the death of his saints" Psalm CXVI 15 "Behold the bridegroom cometh Go ye out to meet him" MAT XXV 6 Written beneath age on marker

Written beneath Psalm on marker



Colby Cemetery Stagecoach Road, Sunapee

Approximate Grave Location Signified by "X"



Owner of Record: Unknown

Lot Number: Unknown

Grave Marker(s): Headstone

Other Marker(s): SAR flag holder 1775


FRONT BACK

In memory of Capt.
Joshua Gage & Mrs. Jane
His wife. He died
Dec. 21, 1811 in his
63<sup>rd</sup> year, & she died
April 5, 1812 in her
64<sup>th</sup> year.

Additional Information Source(s)

"Precious in the sight of the Lord is the death of his saints" Psalm CXVI 15 "Behold the bridegroom cometh Go ye out to meet him" MAT XXV 6 Written beneath age on marker

Written beneath Psalm on marker



Colby Cemetery Stagecoach Road, Sunapee

Approximate Grave Location Signified by "X"

# HAMILTON[?], Rebeccah

The state of the s
<b>在这种性的</b>
To the second second

Owner of Record:	Unknown
Lot Number:	Unknown
Grave Marker(s):	Headstone
Other Marker(s):	

In
Memory of
Mrs. Rebeccah
Consort of Mr. Levi
Ha[milt?]on who died
Dec. 5, 1822 in
The 29<sup>th</sup> year
Of her age

Additional Information Source(s)

I	N	$\uparrow$				
ĺ						
ſ					$\mathbf{X}$	
ſ						
Ī						
ſ						
ſ						
ſ						
ſ						
ſ						
ſ						
Ī						
İ						
ŀ						
L						

Colby Cemetery Stagecoach Road, Sunapee

Approximate Grave Location Signified by "X"



Owner of Record:	Unknown
Lot Number:	Unknown
Grave Marker(s):	Headstone
Other Marker(s):	
•	

FRONT	BACK
Mr. Isaac Messer Died Oct. 21, 1827 Age 59	

N	$\rightarrow$					
		$\mathbf{X}$				
			_			

Colby Cemetery Stagecoach Road, Sunapee

Approximate Grave Location Signified by "X"

	An other S
1152 12 1 13	
A Waller	THE PARTY OF
Is your la	A
ation From	元186年
1.50	
<b>经验收入</b>	
<b>《流流》等为</b>	
10000000000000000000000000000000000000	THE RESIDENCE OF THE PERSON OF

Owner of Record:	Unknown
Lot Number:	Unknown
Grave Marker(s):	Headstone
Other Marker(s):	

FRONT	BACK
Polly Wife of Isaac Messer Died Feb. 7, 1862 Age 86 years	

N	$\rightarrow$				
		X			

Colby Cemetery Stagecoach Road, Sunapee

Approximate Grave Location Signified by "X"

# PERKINS, Deborah

	<b>与书记证书</b>	200
Company of the Company		California Co
	a Call Control	
And the second	SE TRUIT	200
Sept. 1888 1888	STORY OF STREET	TO WAY
200 3 7 S S S S S S S S S S S S S S S S S S		
	(SEE SEE	<b>332.75</b>
	DESIGNATION OF THE PARTY OF THE	A PROPERTY.
N 18-W		9559B
**************************************		120
		184
		The second
22 4 2 1 2 2 3 3 3		
		1
The original		
S10		353
		SEE 1850
<b>的是是生</b>		
		Section 1
A CONTRACTOR OF THE PARTY OF TH		2016
		100
AND THE RESIDENCE OF THE PARTY	ON REPORTED STATE	STATE OF THE PARTY.

Owner of Record:	Unknown
Lot Number:	Unknown
Grave Marker(s):	Headstone
Other Merlean(a):	
Other Marker(s):	

FRONT	BACK
Mrs. Deborah Perkins Wife of Mr. Icabod Perkins died July 17, 1810 in the 72 <sup>nd</sup> year Of her age	

Additional Information Source(s)

"Precious in the sight of the
Lord is the ...[illegible]..."

Verse beneath age on marker

N	$\rightarrow$				
	X				

Colby Cemetery Stagecoach Road, Sunapee

Approximate Grave Location Signified by "X"

FA W
de la companya de la companya de la companya de la companya de la companya de la companya de la companya de la
ANT THE WOOD
Transport of the factor

Owner of Record:	Unknown
Lot Number:	Unknown
Grave Marker(s):	Headstone
Other Marker(s):	
•	

FRONT	BACK
Hannah Wife of Nathaniel Perkins Esq. Died Sept. 7, 1847 Age 76 years	
Died	

Additional Information	Source(s)

	N	$\uparrow$				
	X					

Colby Cemetery Stagecoach Road, Sunapee

Approximate Grave Location Signified by "X"

Stagecoach R	oad	

COLUMN TO THE PROPERTY.	SAME AND AND ADDRESS OF	THE RESERVE AND ADDRESS OF THE PARTY OF
AND THE PERSON NAMED IN COLUMN	ASSESSMENT OF THE PARTY OF THE	THE PERSON NAMED IN
PODDED ZAGO CONTRACTOR	ARTICLE OF SECURITY AND ADDRESS.	100 miles
CONTRACTOR CONTRACTOR		April 200 (1975)
100000000000000000000000000000000000000		AND DESCRIPTIONS
AND DESCRIPTION OF SHAPE		THE RESERVE OF THE PARTY OF THE
Contract Con		100 100 100
THE STREET, ST	ACCOUNTS OF THE OWNER, OR SHOULD SEE THE	100 PM
MANAGEMENT AND AND AND AND AND AND AND AND AND AND	CONTRACTOR OF A PARTY LANGE	MATERIAL CONTRACTOR
APRIL 1997 1 200 100 100 100 100 100 100 100 100 1	THE RESERVE OF THE PARTY OF THE PARTY.	CANADA CONTRACTOR AND AND AND AND AND AND AND AND AND AND
CONTRACTOR AND ASSESSMENT OF THE PERSON OF T	All the property of the proper	S123.3750 to 40003 2130
THE RESERVE OF THE PROPERTY OF	ECHELLA VALUE OF DAY	20 March 19 19 19 19 19 19 19 19 19 19 19 19 19
COMPANY OF STATE OF S	SHIRLSON ON THE RESIDENCE OF	CONTRACTOR CONTRACTOR
The second secon	DOMESTIC STATE OF THE STATE OF	THE RESIDENCE OF THE PARTY OF T
Company of the Compan	PROPERTY OF STREET	ACCUSE THE RESERVE
STATE OF THE PARTY	ALTERNATION ACTORNATION	THE STREET STREET
A STREET, STREET, PRINTED	PARKET AND SERVICE OF	CONTRACTOR DESCRIPTION
AND DESCRIPTION OF THE PARTY OF	NAME OF TAXABLE PARTY.	ASS. SHOW YOU SHALLS!
GO THE STREET, N. P. S. L. P.		
	ATTACHED BETTER TO THE RESIDENCE OF THE PERSON OF THE PERS	A SUBSTITUTE OF THE SUBSTITUTE
A CONTRACTOR OF THE		A 25 (1975)

Owner of Record:	Unknown
Lot Number:	Unknown
Grave Marker(s):	Headstone
Other Marker(s):	
	·

FRONT	BACK
Erected In memory of Mr. Icabod Perkins Who died July 27, 1816 in the 84 <sup>th</sup> Year of his age	

Additional Information Source(s)

"Be thou faithful unto death And I will give thee a crown"

Output

Description:

Output

Descript

N	$\rightarrow$				
	X				

Colby Cemetery Stagecoach Road, Sunapee

Approximate Grave Location Signified by "X"

# **PERKINS, Nathaniel**



Owner of Record:	Unknown
Lot Number:	Unknown
Grave Marker(s):	Headstone
Other Marker(s):	

Source(s)

FRONT	BACK
Nathaniel Perkins Died Jan. 21, 1850 Age 83	

Additional Information "Our labors done securely laid in this Verse beneath age on marker Our last retreat, unheeded o'er our silent

Dust the storms of life shall blast"

Colby Cemetery Stagecoach Road, Sunapee

Approximate Grave Location Signified by "X"

Stagecoach Road

# **PERKINS, Nathaniel**

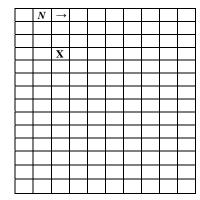
	iet ere	
4	Stra Varbanie v Hannah Perk	COLUMN PARTIES
	and Oct. 18-18	

Owner of Record:	Unknown
Lot Number:	Unknown
Grave Marker(s):	Headstone
Other Marker(s):	

FRONT BACK

Nathaniel Perkins
Son of
Esq. Nathaniel
& Hannah Perkins
Died Oct. 18, 1837
Age 42

Additional Information Source(s)



Colby Cemetery Stagecoach Road, Sunapee

Approximate Grave Location Signified by "X"

10 M
The Park of the Pa
ARAHWPERKINS
" Wife of
Win. Young.
DIED
Mars 11, 1872
E. 32 yrs. brens.
Though the second
the second secon

Owner of Record:	Unknown
Lot Number:	Unknown
Grave Marker(s):	Headstone
Other Marker(s):	
•	

FRONT	BACK
Sarah W. Perkins Wife of Wm. Young Died Mar. 11, 1872 Age 72 years 6 months & 2 days	DACK
& 2 days	

N	1				
				X	

Colby Cemetery Stagecoach Road, Sunapee

Approximate Grave Location Signified by "X"

#### **PERKINS**, Whittier

THE STREET SHOW AND ADDRESS OF THE PARTY OF	A STATE OF THE PARTY NAMED IN	THE RESERVED TO SECURE	ATTEMPT OF THE
1,045	TO SECTION OF THE PARTY OF THE	6000 GO: MRS	< 2005 開金
The second secon	The second secon	of Substitute (Co.)	強性を発生
	THE REAL PROPERTY AND PROPERTY	10000000000	(後級)(数例)
And the second of the second of the second	10000	100,000,000	12 TOTAL SEC. 14
00165.cm (4446456.00)	I VALUE OR SERVICE	は日本のログラフト	E_962/ H988
100 1 A 100 10 10 10 10 10 10 10 10 10 10 10 10		CORRESPONDED TO SECOND	100 100
THE RESERVE OF THE PARTY OF THE	TO SELECTION OF THE PARTY OF TH	menuper cases	27, 200
Contract of the Contract of th	30,000,000,000	78-10-527-06	
PARTY OF THE PARTY OF	SAMPLE AND CONTROL	Mary Control of the	100/08/27
	20000000000	37467	55.55KP######
	- 400550000000	000000000000000000000000000000000000000	2006-00-00-00-00-00-00-00-00-00-00-00-00-
and the second second second	<ul> <li>- LGBDPSNDD 2000</li> </ul>		6153.232.5598
The second secon	ARRONAL STATES	Production V.	
SECURITY AND DESCRIPTION OF			POPPLIED BY
CARLO SANCTONIO CAR			CONTRACTOR
25 July 2010 CO. 2010			1200011100
The second secon			CHEST THE
100 At 100 At 1 manual			27 S 1/1 (B)
			MARKET TO STATE
PURPLE SHARE THE PARTY OF THE P			MATERIAL COST
PERSONAL PROPERTY.			MEDISARUS 152
0.700.000.000			The Section of the Se
u-75-50-00-00-00-00-00-00-00-00-00-00-00-00			BL-2007589
A STATE OF THE STA			SECOND VIEW
251/55K, 2552B-85			ALCOHOLD ST
25-551-0425031496			STATE OF THE PARTY OF
F21-37-50-00 P10-0000			TELEPHONE STATE
SECTION AND DESIGNATION AND DE			G357 - BH
Control of the second			DESIGN MEDICAL
550242024033			SCHOOL SECTION
SECTION SERVICES			Children and the last
(25000000) SUCCES			923, 2019/5/80
CHESCHOOL PORCH IN	TO BORDONICHON	DESCRIPTION ASSESSMENT	
10002000	NG DECEMBERS	CONTRACTOR OF THE PARTY OF THE	100000000000000000000000000000000000000
SECURITY SECURITY SECURITY	SEA MARKETANES CO. C. C.	OR OTHER DESIGNATION OF THE PERSON NAMED IN	453500000
200 JUNE 1988 PORT			CONTRACTOR OF STREET
PERSONAL CONTRACTOR			STATE OF THE PARTY
1000000 E-100000			
**************************************			SOURCE STORY
			200200000000000000000000000000000000000
	IN THE RESIDENCE WAS		STREET, STREET
SERVICE CANCELLOS	CLA URBOUNGESUN	NO - ROBBINS	
CONTRACTOR OF THE PARTY OF THE			
STATE OF THE STATE			
DODGE STATE		55 CO PO	Dec 11920000
200 St. Co.	COLUMN TO STATE OF THE PARTY OF	W 10 10 10 10 10 10 10 10 10 10 10 10 10	Control of the Control
Aug Thursday	COLUMN TO SERVICE STREET	Married Street, Square,  THE STATE OF THE S	
A PACTURE OF STREET	STATE OF THE PARTY	1 - Thinks 15 15	-CONTRACTOR (CARE)
	SHOW THE RESERVE	C. Vindon A. S	Maria
		CONTRACTOR OF STREET	CANCEL SECTION
ACCOUNTS OF THE PARTY OF THE PA		2000 THE RESERVE	A 100 PM
STATES AND LOSS OF	THE RESERVE OF THE PARTY OF THE	NAME OF TAXABLE PARTY.	CO MANAGEMENT

Owner of Record:	Unknown
Lot Number:	Unknown
Grave Marker(s):	Headstone
Other Marker(s):	
	<u>.                                      </u>

Erected
In memory of Whittier
Perkins Esq. who
Died Aug. 16, 1813
In the 50<sup>th</sup> year of
His age

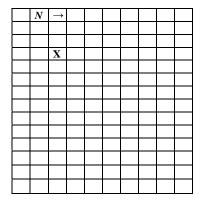
Additional Information

Source(s)

"And I heard a voice from Heaven Saying unto me Blessed are

The dead which are in the Lord" Revel 14:13

verse beneath age on marker



Colby Cemetery Stagecoach Road, Sunapee

Approximate Grave Location Signified by "X"

FORE THE STATE OF
CONTROL OF THE PROPERTY OF THE
EXECUTION CONTROL TO A SECURIOR OF A SECURIO
STATES AND A STATE OF THE PROPERTY OF THE PROP
<b>建筑地震的 1995年 1995年 1998年 1998年 1998年 1998年 1998年</b>
2000 WILLIAM CO. C.
THE CONTROL OF THE PARTY OF THE
SECTION AND PROPERTY OF THE PR
APPLICATE FOR AN APPLICATION AND APPLICATIONS AND APPLICA
STEEL STEEL STEEL ASP & TO STATE STEEL STE
SHERE SHEET AND A SECOND OF THE SECOND OF THE SECOND OF THE SECOND OF THE SECOND OF THE SECOND OF THE SECOND OF THE SECOND OF THE SECOND OF THE SECOND OF THE SECOND OF THE SECOND OF THE SECOND OF THE SECOND OF THE SECOND
CONTROL OF THE PROPERTY OF THE
THE PROPERTY OF THE PARTY OF TH
<b>网络拉拉斯斯尼斯</b> "你们是这个人的一个人的一个人的一个人的一个人的一个人的一个人的一个人的一个人的一个人的一
COM TO THE RESIDENCE OF THE PROPERTY OF THE PR
5000mm 100mm
· 自然的 · 自然 · 自然 · 自然 · 自然 · 自然 · 自然 · 自然
是一种的一种的一种的一种的一种的一种的一种的一种的一种的一种的一种的一种的一种的一
STATE OF THE REPORT OF THE PARTY OF THE PART
是1000000000000000000000000000000000000
图像是一种是一种的一种。 1100年,1100年,1100年,1100年,1100年,1100年,1100年,1100年,1100年,1100年,1100年,1100年,1100年,1100年,1100年,1100年,1100年,1100年,1
是是一种的一种,但是一种的一种的一种,但是一种的一种的一种。
THE RESERVE AND ADDRESS OF THE PARTY OF THE
TO THE RESERVE OF THE PROPERTY OF THE PARTY
SHOOL SECTION OF THE PROPERTY
THE PLANT HAS SEEN TO SEE THE PARTY OF THE P
AND THE PARTY OF T
THE PROPERTY OF THE PROPERTY O
THE RESIDENCE OF THE PARTY OF T

Owner of Record: Lot Number:	Unknown Unknown
Grave Marker(s):	Headstone
Other Marker(s):	

FRONT	BACK
Alvan son of Thomas & Hepzibah Pike Died Jan. 1, 1806 Age 12 days	

I	N	$\rightarrow$				
I						
			X			
Ì						

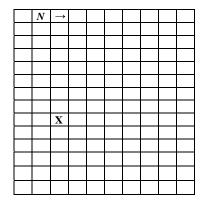
Colby Cemetery Stagecoach Road, Sunapee

Approximate Grave Location Signified by "X"

Charles to be a superior of the same	The second secon
CONTRACTOR CONTRACTOR	
DEFENDED AND ACTION OF THE PARTY.	
	THE PERSON NAMED IN COLUMN TWO IS NOT THE OWNER, THE PERSON NAMED IN COLUMN TWO IS NOT THE OWNER, THE PERSON NAMED IN COLUMN TO SECURE AND ADDRESS OF THE PERSON NAMED IN COLU
SHOULD SHOULD SHOW THE	Committee of the Commit
	COMPRESSOR CONTRACTOR AND ADDRESS OF THE PROPERTY OF THE PROPE
CONTRACTOR OF THE PROPERTY OF	THE COURSE SECTION AND ADDRESS OF THE PERSON OF
CONTRACTOR CONTRACTOR CO.	ACCIPATION CONTRACT C
CONTROL OF THE REAL PROPERTY.	
HEADERS CONTRACT AND ADDRESS.	
AND DESCRIPTION OF THE PROPERTY OF THE PARTY	March 1990 Committee of the Committee of
CONTRACTOR ASSESSMENT	COPYLLARIOUS CO CATAMORE SOMEOUS CO
Charles and the second second second	Control of the Contro
	N 1987 A C . 2 1975 STREET, 1887 ST
	THE RESERVE AND ADDRESS OF THE PERSON OF THE
	A SHARLE AND A SHARLEST AND A SHARLE
CONTRACTOR OF THE PARTY.	
2000 2000 1500 April 1000	STATE OF THE PARTY
Physical Company of the Company of t	A REST OF A SECURITION OF THE SECURITION OF
CONTRACTOR OF THE PARTY OF THE	A STATE OF THE PARTY OF THE PAR
\$1000000000000000000000000000000000000	
ALTONOMIC STREET, STRE	
	(GAS) - 455 (GAS)   455 (GAS)   457 (GAS)
CONTRACTOR CONTRACTOR	AND THE PERSON NAMED IN COLUMN TO SERVICE AND ADDRESS OF THE PERSON NAMED ADDRESS OF THE PERSON NAMED IN COLUMN TO SERVICE AND ADDRESS OF
CONSTRUCTION OF THE PARTY OF	
Market Street Street Street Street	
DESCRIPTION OF THE PROPERTY.	AND THE RESIDENCE OF THE PARTY
THE PERSON ASSOCIATION	
STATE OF THE PARTY	THE REPORT OF THE PARTY OF THE
THE STATE OF THE S	SCHOOL STATE OF THE CONTRACT O
A SOUTH AND DESCRIPTION OF THE PARTY.	The second secon
CONTROL DESIGNATION	
MARKET CONTRACTOR OF THE PARTY	
CONTRACTOR AND ADDRESS OF THE	THE RESIDENCE AND PROPERTY OF THE PARTY OF T
00000000000000000000000000000000000000	
Company of the Compan	CONTRACTOR OF THE PARTY OF THE
1.73-80 E 30 M SHARES	AND THE RESIDENCE AND ASSESSMENT OF THE PARTY OF THE PART
PERCENTIAL PROPERTY AND ADDRESS OF THE PERCENTY AND ADDRES	CO. 3 THREE PROPERTY AND ADDRESS OF \$ 142 ACCUSING STORY
	AND DESCRIPTION OF THE PARTY OF
	244 NORTH CONTY 12 1 AND STREET
COOK SERVICE SERVICE SERVICES	CONTRACTOR W. Z. V. BEINGERSCOR
RS200-68024 - COSSEC 2001	Provide School Control of the Provide School of the Control of the
CONTRACTOR OF THE PROPERTY OF	CONTRACTOR OF THE PROPERTY OF
TO THE PERSON NAMED IN	CARCOLOGICAL CONTRACTOR OF THE PROPERTY OF THE
CONTROL OF THE PARTY OF THE PAR	DATE OF THE PROPERTY OF THE PR
TO SHOULD	THE HELDER BOOK AND AND AND AND AND AND AND AND AND AND
PAGE TO SELECT THE SEL	
	CONTROL SANDENSKING OF THE SANDENSKING OF
1201012000000 1201000	CONTROL OF THE PARTY OF THE PAR
STATE OF THE PARTY	THE RESIDENCE OF THE PARTY OF T
STATE OF THE PARTY OF THE PARTY.	The Late of the Control of the Contr
Section Section Section 1981	A STATE OF THE PARTY OF THE PAR
	2000 C 100 C
THE RESERVE OF THE PARTY OF THE	AND THE PARTY OF T
	THE COLLARS HAVE IN THE SHORE SHOULD BE
STREET, STREET	THE RESERVE AND PROPERTY AND PARTY OF THE PA
AND ASSESSMENT OF THE PARTY OF	STATE OF THE PROPERTY OF THE P

Owner of Record:	Unknown
Lot Number:	Unknown
Grave Marker(s):	Headstone
Other Marker(s):	

FRONT	BACK
Hepzibah	
Wife of Thomas Pike	
Died March 23, 1867	
Age 85 years 7 months	



Colby Cemetery Stagecoach Road, Sunapee

Approximate Grave Location Signified by "X"

1

Owner of Record:	Unknown
Lot Number:	Unknown
Grave Marker(s):	Headstone
Other Marker(s):	

FRONT	BACK
Thomas Pike Esq. Died May 4, 1841 Age 63 years	
Additional Information	Source(s)

N	$\rightarrow$				
- 1					
	X				

Colby Cemetery Stagecoach Road, Sunapee

Approximate Grave Location Signified by "X"

# RICHARDS, Genelle M.

が変更	CONCEPTE M. RICHARDS ULY 20 1920 — DITY 20 20045 UH ORSTIRED WITH COUR. COMPARSSION & HUMOR.

Owner of Record:	Unknown
Lot Number:	Unknown
Grave Marker(s):	Pillow marker
Other Marker(s):	
	<u>.                                      </u>

FRONT	BACK
Genelle M. Richards July 29, 1920 – July 20, 2004 Who inspired with Love, compassion & humor	

Additional Information Source(s)

N	$\rightarrow$				
				X	

Colby Cemetery Stagecoach Road, Sunapee

Approximate Grave Location Signified by "X"

#### SIMPSON, Frank H.



Owner of Record: Unknown
Lot Number: Unknown
Grave Marker(s): Memorial, small

Other Marker(s): VFW Flag holder

FRONT BACK

Frank H. Simpson II
Col. U. S. Marine Corps
World War II
Dec. 18, 1918 – Mar. 3, 1999

Additional Information Source(s)

Cremation 1999 Sunapee town report, page 112

N	$\rightarrow$				
	X				

Colby Cemetery Stagecoach Road, Sunapee

Approximate Grave Location Signified by "X"

		10000
ALES ST.		April 1975
DO THE STREET		200 12 12 12 12 12 12 12 12 12 12 12 12 12
a Maria		18 10 10 10 10 10 10 10 10 10 10 10 10 10
to Live Service		ALC: NO SER
15 15 A	1.454	2, 3,7,85
1 1 1 1 1 1 1 1 1 1 1 1 1 1 1 1 1 1 1	and the state of t	
The same of	100	The second second
CONTRACTOR AND ADDRESS OF THE	A STATE OF THE PARTY OF THE PAR	Action to the second
	60000000	
2 2 3 60	* STREET, STRE	
	<ul> <li>1 #-2000000000000000000000000000000000000</li></ul>	
The second second second	ACCRECATION OF THE PARTY OF THE	
The state of the s	THE RESERVE AND ADDRESS OF THE PARTY OF THE	THE RESERVE OF THE PERSON NAMED IN COLUMN TWO IS NOT THE PERSON NAMED IN COLUMN TWO IS NAMED IN COLUMN TWO IS NAMED IN COLUMN TWO IS NAMED IN COLUMN TWO IS NAMED IN COLUMN TWO IS NAMED IN COLUMN TWO IS NAMED IN COLUMN TWO IS NAMED IN COLUMN TWO IS NAMED IN COLUMN TWO IS NAMED IN COLUMN TWO IS NAME
Committee of the Commit		THE REAL PROPERTY.
THE PROPERTY AND PARTY AND		SCHOOL STREET, SPAN
CONTRACTOR OF THE PERSON NAMED IN	THE RESERVE TO SERVE THE S	10 P. C.
AND DESCRIPTION OF THE PERSON NAMED IN COLUMN TWO IS NOT THE PERSON NAMED IN COLUMN TWO IS NAMED IN COLUMN TWO IS NAMED IN COLUMN TWO IS NAMED IN COLUMN TWO IS NAMED IN COLUMN TWO IS NAMED IN COLUMN TWO IS NAMED IN COLUMN TWO IS NAMED IN COLUMN TWO IS NAMED IN COLUMN TWO IS NAMED IN COLUMN TWO IS NAMED IN COLUMN TWO IS NAMED IN COLUMN TWO IS NAMED IN COLUMN TWO IS NAMED IN COLUMN TWIND TWO IS NAMED IN COLUMN TWO IS NAMED IN COLUMN TWO IS NAMED IN		THE PERSON NAMED IN
Males Carrier and Parish	THE PARTY OF THE P	A PRINT BARRIO
AND THE RESERVE AND THE PERSON NAMED IN	THE PARTY	Service Programme
THE RESERVE OF THE PERSON NAMED IN	100 May 200 Ma	COST CONTRACTOR
V224262599503	THE PARTY OF THE P	A 100 10 10
D	100 Sept. 10. 10.	* 10000
STATE OF THE PERSON NAMED IN	7.0 (2000)	100 mg
627,728 TOMPSTONE	AND THE PERSON NAMED IN	1 300
CONTROL OF LABOUR	the state of the s	300000000000000000000000000000000000000
SERVICE WAR CHIEF SAC		7757305745
CONTRACTOR SERVICES	THE RESERVE OF THE PARTY OF THE	
<b>建设设置的设施</b> (2.4.2.18)	A 100 100 100 100 100 100 100 100 100 10	3 2 3 3 3 3 3 3 3 3 3 3
AND THE PARTY OF T	THE PARTY OF THE P	THE PERSON
CONTRACTOR AND ADDRESS OF THE		100000000000000000000000000000000000000
		100000000000000000000000000000000000000
		TO SOME WASHINGTON
		A 100 POST NO.
AND STREET STREET		100000000000000000000000000000000000000
Meliodol (Alla Servicia de Caracillo)		A CONTRACTOR OF THE PARTY OF TH
25C-26T-20C-26C2-26C4-26III		Section 2
DANSE SECTION OF THE PERSON OF		Collection on the
AND DESCRIPTION OF THE PERSON		
BOOK TO SHOW THE NAME OF THE PARTY.		STATE OF THE PARTY
A SECURITION OF THE SECURITION		THE REAL PROPERTY.
THE RESIDENCE OF THE PARTY OF T	THE PARTY OF THE PARTY OF	The test to the
100 P. C.	Fire Start Developed, and Colored St.	2000 000 000 000
Management of the Control of the Con	CONTRACTOR OF THE PROPERTY OF	202000000000000000000000000000000000000
CONTRACTOR OF THE SECOND	CONTRACTOR OF THE PARTY OF THE	CHICAGO AND SON

Owner of Record: Unknown
Lot Number: Unknown
Grave Marker(s): Headstone

Other Marker(s): Revolutionary War Vet flag holder

FRONT	BACK
Capt. Abiathar Young died June 14, 1827 Age 74 years	

Additional Information Source(s)

"To die is gain" Written beneath age on marker

N	$\rightarrow$				
				X	

Colby Cemetery Stagecoach Road, Sunapee

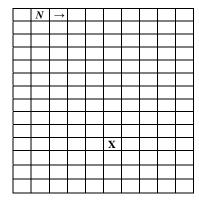
Approximate Grave Location Signified by "X"

A PARTY AND	
altimet	

Owner of Record:	Unknown
Lot Number:	Unknown
Grave Marker(s):	Headstone
Other Marker(s):	

EAUTA E.
Daughter of
Moses A. &
Elizabeth S.
Young
Died
Dec. 20, 1847
Age 7 years & 8 months

Additional Information Source(s)



Colby Cemetery Stagecoach Road, Sunapee

Approximate Grave Location Signified by "X"

MARY  wife of Cup 6  Monther Value  (For Mary 10.15)	9678004

Owner of Record:	Unknown
Lot Number:	Unknown
Grave Marker(s):	Headstone
Other Marker(s):	

FRONT	BACK
Mary Wife of Capt. Abiathar Young Died May 10, 1841 Age 84	

N	$\rightarrow$				
			X		

Colby Cemetery Stagecoach Road, Sunapee

Approximate Grave Location Signified by "X"

100		A.A.	
-	ALCOHOLD STREET		
MARKET TO SERVICE TO S			, 建
San In		STATE OF	
Selection	SAR	AIII.	
10000		of Cap	c. 3
		1 t 15it (	
			3
NAME OF THE PARTY.	The state of	Land .	124
150			
	<b>A</b>		
S.C. S. S.C. S. S.	The same and		

Owner of Record:	Unknown
Lot Number:	Unknown
Grave Marker(s):	Headstone
Other Marker(s):	

FRONT	BACK
Sarah Daughter of Capt. Abiathar Young Died Sept. 14, 1836 Age 50	

N	$\rightarrow$						
						X	
	N	<i>N</i> →	N →	<i>N</i> →	N ->		

Colby Cemetery Stagecoach Road, Sunapee

Approximate Grave Location Signified by "X"

ELM.
The state of the s
SARAHWIPERKINS
Wife of
Win. Young. DIED World 1872
dear 2 dears

Owner of Record:	Unknown
Lot Number:	Unknown
Grave Marker(s):	Headstone
Other Marker(s):	

FRONT	BACK
Sarah W. Perkins Wife of Wm. Young Died Mar. 11, 1872 Age 72 years 6 months & 2 days	D. KCK

N	1				
				X	

Colby Cemetery Stagecoach Road, Sunapee

Approximate Grave Location Signified by "X"

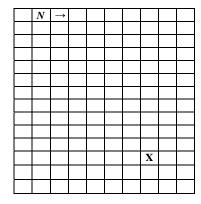
1 100	The same	1
The same		250
		2.50
400	4 4 300	
	A STATE OF THE PARTY OF	4
Same of	A STATE OF THE PARTY OF THE PAR	Section 1
	-	2000
AND ASSESSMENT OF THE	CONTRACTOR STATE	C CONTRACTOR
		The Management of the Land
		E 720 HA
		医神经炎
Service Control of the last	March Comment	黑 2505世
MARKETON AND THE PERSONS AND T		
Mension 1200	ILLIAMYOUNG	
DESCRIPTION AND ADDRESS OF THE PERSON ADDRESS OF THE PERSON AND ADDRESS OF THE PERSON AND ADDRESS OF THE PERSON ADDRESS OF THE PERSON ADDRESS OF THE PERSON ADDRESS OF THE PERSON ADDRESS OF THE PERSON ADDRESS OF THE PERSON ADDRESS OF THE PERSON ADDRESS OF THE PERSON ADDRESS OF THE PERSON ADDRESS OF THE PERSON ADDRESS OF THE PERSON ADDRESS OF THE PERSON AD	C PARTY AND PROPERTY.	District Street
		85A(7)
10 3 15 10 10 10 10 10 10 10 10 10 10 10 10 10	VIII 20, 1874	10 mg 10 mg
<b>经有的</b>		
CONTROL CONTROL	Present inter	
AND THE RESERVE	The country of	
	No. of the Control of	0.00
		CO CO COMPANY
Section Committee		Transaction of the same
COLUMN TO SECURE		200,162
	SEC SO SELECTION OF SECURITION	100000
		4
THE RESERVE OF THE PERSON NAMED IN	<b>阿里安全</b>	
	STATE OF THE PARTY	とをは
MANAGEMENT OF THE PARTY OF THE		

Owner of Record: Unknown
Lot Number: Unknown
Grave Marker(s): Headstone

Other Marker(s): Civil War Vet flag holder

Capt.
William Young
Died
Aug. 20, 1874
Age 77 years 1 month
& 21 days

Additional Information Source(s)



Colby Cemetery Stagecoach Road, Sunapee

Approximate Grave Location Signified by "X"

THE RESERVE OF THE PROPERTY OF
A CONTRACTOR OF STREET
<b>《范围》的《西班牙》</b>
因是2000年1月1日 · 1000年1月1日 · 1000年1月 ·
DIETY THE PARTY OF
William November
Sarah William Wife.
Print Sept. WHE HA
The Line The Line
to math falls on respondence
Northwest of the first but the state of the
The second secon
The sport of the factor of the control of the contr
Tolker the San San San San San San San San San San
<b>是美国人民民民民民民民民民民民民民民民民民民民民民民民民民民民民民民民民民民民民</b>

Unknown
Unknown
Headstone

FRONT BACK

William P.
Only son of
William Young Esq.
& Sarah W. his wife
Died Sept. 7, 1841
Age 7 years 4 months 16 days

Additional Information

Source(s)

"The gentle William weeps no more His earthly sorrows all are o'er No inward struggles doth he bear Nor marks of untold suffering wear A little time on earth he spent 'Till God for him his angels sent And then on time he closed his eyes To wake in glory in the skies' Verse beneath age on marker

N	1				
				X	

Colby Cemetery Stagecoach Road, Sunapee

Approximate Grave Location Signified by "X"