#### **SOUTH CEMETERY**

#### **Introductory Notes**

WHO:

This grouping covers those individuals (last names H thru L) whose names are recorded, from grave markers, prior transcription efforts or town records, as being buried in the South Cemetery in Sunapee.

• Information is presented alphabetically, by last name, and entries include both married and maiden names, if known.

WHAT:

Each entry includes a picture, cemetery chart, inscriptions for all known marker types (memorial, locational, corner, etc), and any additional information available from town or gravesite records.

WHERE: Entries are provided for current markers in the shaded section shown.

PART →

COLD
PART →

PART →

South Cemetery, Harding Hill Rd. Sunapee

WHEN: Information is current as of 18 June 2007.

Harding Hill Road

WHY:

This work is presented to the town of Sunapee, NH for the benefit of genealogists and others seeking detailed information regarding Sunapee burials at this location.

NOTE:

The following 11 individuals are identified either within the Sunapee Town Report for the years listed or within Sunapee Cemetery Transcriptions by Ethel Norris as buried within this cemetery. Neither markers nor locational information have been found regarding these burials and, as a result, entries for these individuals are **not** included in this grouping.

Researchers are urged to review the transcription information recorded by both Ethel Norris (ca. 1918, with additional genealogical information) and Joseph Hill (1989) also available at the Abbott Library, Sunapee.

- 1944 Infant Dodge
- 1944 Cynthia Blaisdell
- 1945 Stephen L. Colby
- 1947 Hattie E. Abigail
- 1952 Elijah Carter
- 1972 Amy Wiggins
- Florence Babb
- Hannah S. Currier, died May 6 1841, age 11 years
- Safford D. Dodge, died April 11, 1850, age 28 days
- Lillis J. Greely, died July 7, 1864, age 2 years 5 months
- Ralph Greeley

Karl R. Jonas Sunapee, NH 18 June, 2007

#### HADLEY, Ella A.



Owner of Record: Unknown Lot Number: Unknown Grave Marker(s): Monument

Other Marker(s): Foot markers: Ella; Almon; John;

Rebecca; Lydia; Elizabeth; John Jr; Ellen; Henry; Laura; Hannah

BACK **FRONT** 

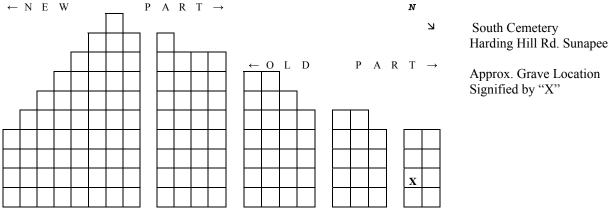
[west side] John Angell 1778 - 1844Rebecca Way his wife 1778 - 1851Lydia their daughter 1808 - 1862John Angell, Jr. 1809 - 1882Elizabeth Titus his wife 1812 - 1859Almon Angell 1839 - 1911Ella A. Hadley his wife

1852 - 1912

[east side] Ellen daughter of J & E Angell 1844 - 1849Hannah S. wife of John Angell, Jr. 1819 - 1897Henry M. Angell 1836 - 1865Laura E. Smart his wife 1839 - 1914

Additional Information Source(s)

"A" At top of marker "ANGELL" At base of marker



Approx. Grave Location

Signified by "X"

# HAMEL, Priscilla M.

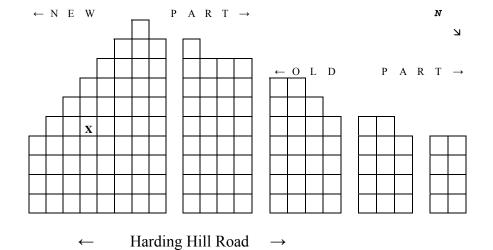
	metrico.
	TI
E AMELIA DO	
PRISCILLA MODE	1
	8
	17
是"这个"的"一个"的"一个"的"一个"的"一个"的"一个"的"一个"的"一个"的"一	

Owner of Record:	Unknown
Lot Number:	56 graves 1&2
Grave Marker(s):	Memorial
Other Marker(s):	

FRONT	BACK
HAMEL	
Ralph J. Priscilla M. 1922 – 1991 1924 -	

Additional Information Source(s)

Ralph J. Hamel, 10/31/91, grave #1 Sunapee cemetery records, South cemetery chart



South Cemetery Harding Hill Rd. Sunapee

## HAMEL, Ralph J.

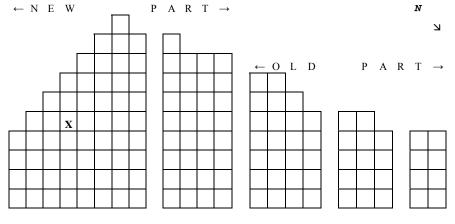
	-c-10	6
	HAMEL	T NOW
a sufficient	PRISCILLA	MID
3. B		

Owner of Record:	Unknown
Lot Number:	56 graves 1&2
Grave Marker(s):	Memorial
Other Marker(s):	
•	_

FRONT	BACK
HAMEL	
Ralph J. Priscilla M. 1922 – 1991 1924 -	

Additional Information Source(s)

Ralph J. Hamel, 10/31/91, grave #1 Sunapee cemetery records, South cemetery chart



← Harding Hill Road →

South Cemetery Harding Hill Rd. Sunapee

## HARRISON, Edith P.



Owner of Record: Mrs. John Harrison

Lot Number: 28 10x16

Grave Marker(s): Quartz stone

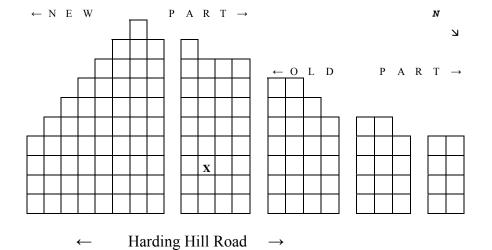
Other Marker(s): Flat

FRONT	BACK
HADDICON	
HARRISON	

Additional Information

Edith P., 1909 – 1989 Lot 28, \$25, issued to Mrs. John Harrison, July 17, 1970 Lot 28, John Paul Harrison, Feb. 22, 1970, age 26, cement vault grave 1 Edith Paul Harrison, Oct. 27, 1989, grave 2 Source(s)

Flat marker Sunapee cemetery records, Deed book 2, cert 145 Sunapee cemetery records, South cemetery chart



South Cemetery Harding Hill Rd. Sunapee

## HARRISON, John P.



Owner of Record: Mrs. John Harrison

Lot Number: 28 10x16

Grave Marker(s): Quartz stone

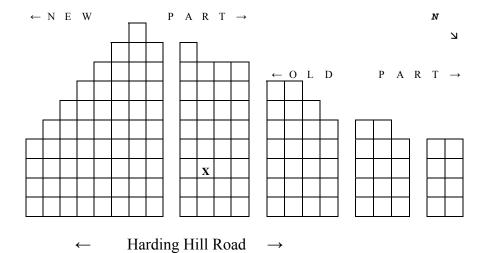
Other Marker(s): Flat

FRONT	BACK
HARRISON	

Additional Information

Edith P., 1909 – 1989 Lot 28, \$25, issued to Mrs. John Harrison, July 17, 1970 Lot 28, John Paul Harrison, Feb. 22, 1970, age 26, cement vault grave 1 Edith Paul Harrison, Oct. 27, 1989, grave 2 Source(s)

Flat marker Sunapee cemetery records, Deed book 2, cert 145 Sunapee cemetery records, South cemetery chart



South Cemetery Harding Hill Rd. Sunapee

## **HOLMES, Lucia Ann**



Owner of Record:	Dura R. Putney
Lot Number:	3 10x24
Grave Marker(s):	Monument
Other Marker(s):	

FRONT BACK

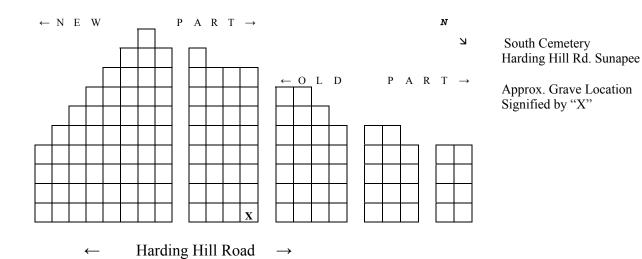
Lucy Jane Holmes Wife of Albert Runals 1835 – 1918 Lucia Ann Holmes 1835 – 1925 Lucian Holmes 1835 - 1835 Dura Ransom Putney 1872 – 1932 His wife Marcia A. Runals 1878 – 1945

Additional Information

Source(s)

"RUNALS"
"PUTNEY"
Lot #3, price \$15, issued to Dura R. Putney, 20 Nov. 1918

At base of monument [west side]
At base of monument [east side]
Sunapee cemetery records, Deed book 1, cert #8



#### **HOLMES**, Lucian



Owner of Record:	Dura R. Putney
Lot Number:	3 10x24
Grave Marker(s):	Monument
Other Marker(s):	
	-

FRONT BACK

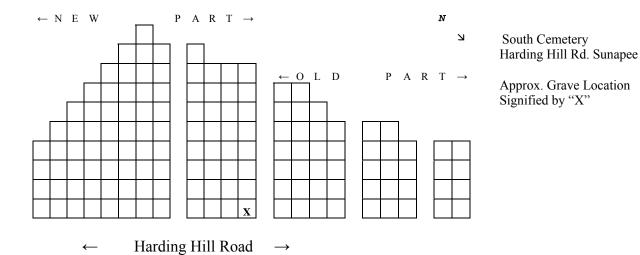
Lucy Jane Holmes Wife of Albert Runals 1835 – 1918 Lucia Ann Holmes 1835 – 1925 Lucian Holmes 1835 - 1835 Dura Ransom Putney 1872 – 1932 His wife Marcia A. Runals 1878 – 1945

Additional Information

Source(s)

"RUNALS"
"PUTNEY"
Lot #3, price \$15, issued to Dura R. Putney, 20 Nov. 1918

At base of monument [west side]
At base of monument [east side]
Sunapee cemetery records, Deed book 1, cert #8



## **HOLMES, Lucy Jane**



Owner of Record:	Dura R. Putney
Lot Number:	3 10x24
Grave Marker(s):	Monument
Other Marker(s):	
•	

FRONT BACK

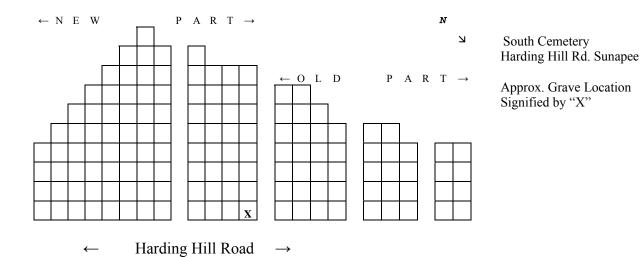
Lucy Jane Holmes Wife of Albert Runals 1835 – 1918 Lucia Ann Holmes 1835 – 1925 Lucian Holmes 1835 - 1835 Dura Ransom Putney 1872 – 1932 His wife Marcia A. Runals 1878 – 1945

Additional Information

Source(s)

"RUNALS"
"PUTNEY"
Lot #3, price \$15, issued to Dura R. Putney, 20 Nov. 1918

At base of monument [west side]
At base of monument [east side]
Sunapee cemetery records, Deed book 1, cert #8



## HOLT, Helen E.



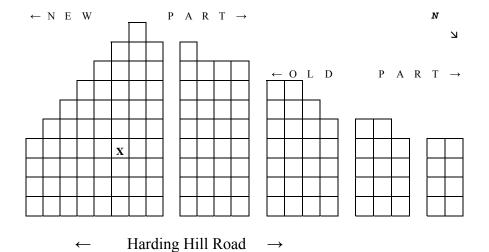
Owner of Record: Lot Number: 43 graves 3&4 Grave Marker(s): Memorial WW II Flag holder Other Marker(s):

**FRONT** BACK HOLT Phillip E. 1907 – 1980 Helen E. 1909 - 1981

Source(s)

Additional Information
Helen Holt, April 15, 1981, grave #3 Phillip E. Holt, Sr., June 16, 1980

Sunapee cemetery records, South cemetery chart



South Cemetery Harding Hill Rd. Sunapee

## HOLT, Phillip E.



Owner of Record: Lot Number: 43 graves 3&4 Grave Marker(s): Memorial WW II Flag holder Other Marker(s):


**FRONT** BACK HOLT Phillip E. 1907 – 1980 Helen E. 1909 - 1981

Additional Information
Helen Holt, April 15, 1981, grave #3

Source(s)

Phillip E. Holt, Sr., June 16, 1980

Sunapee cemetery records, South cemetery chart



South Cemetery Harding Hill Rd. Sunapee

# HOWE, Lyman C.

是他们就是一个一个一个一个一个一个一个一个一个一个一个一个一个一个一个一个一个一个一个
是"我们们的自己的特别,我们可以不是一个一个一个一个一个一个一个一个一个一个一个一个一个一个一个一个一个一个一个
18 THE REST OF THE
NAME OF TAXABLE PARTY OF TAXABLE PARTY OF TAXABLE PARTY.
CONTROL OF THE PARTY OF THE PAR
GAPT.
Life and Artist and Control of the C
CYMAN CHOWE
ADDRESS OF THE PROPERTY OF THE TAXABLE PROPERTY OF THE PROPERT
CONTRACTOR OF THE PROPERTY OF
STREET, COUNTY, CO.
1806-1877
SECULAR SECULAR SECURITY SECUR
CONTROL OF THE PROPERTY OF THE
SOPHRONIA B.
SECURITY OF THE PROPERTY OF TH
The second secon
图1. 使数据数据数据数据数据数据数据数据数据数据数据数据数据数据数据数据数据数据数据
HIS WIFE
1807-1880.
TO THE RESIDENCE OF THE PARTY O
Mark Control of the C
MACOLINE .
SCHOOL FRANCE PERSON STORY
The state of the s
是是这个是是是一个一个一个一个一个一个一个一个一个一个一个一个一个一个一个一个一
THE RESIDENCE OF THE PROPERTY
an English (1995年) (1
CONTROL DE LA CO

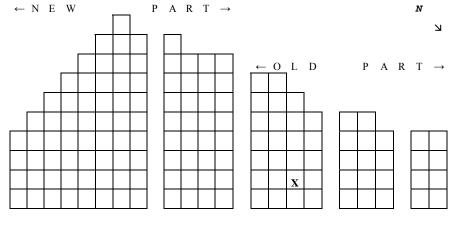
Owner of Record:	Unknown
Lot Number:	Unknown
Grave Marker(s):	Memorial
Other Marker(s):	

FRONT BACK

Lyman C. Howe
1806 – 1877
Sophronia B,
His wife
1807 - 1880

Additional Information Source(s)

Capt. Above name on marker



South Cemetery Harding Hill Rd. Sunapee

Approx. Grave Location Signified by "X"

← Harding Hill Road →

# HOWE, Sophronia B.



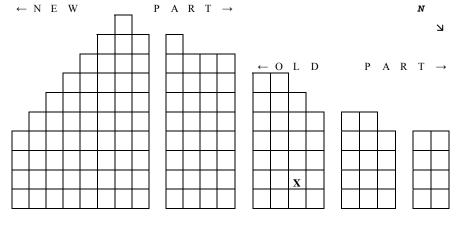
Owner of Record:	Unknown
Lot Number:	Unknown
Grave Marker(s):	Memorial
Other Marker(s):	

FRONT BACK

Lyman C. Howe
1806 – 1877
Sophronia B,
His wife
1807 - 1880

Additional Information Source(s)

Capt. Above name on marker



South Cemetery Harding Hill Rd. Sunapee

Approx. Grave Location Signified by "X"

← Harding Hill Road →



Owner of Record: William H Hoy

Lot Number: 50 10x16

Grave Marker(s): Memorial

Other Marker(s):

Corner markers (4) "H"

Am. Legion flag holder

Military marker

FRONT BACK

HOY
1895 William H. Hoy 1970
His wife
1899 Flora E. Rollins 1963

Additional Information

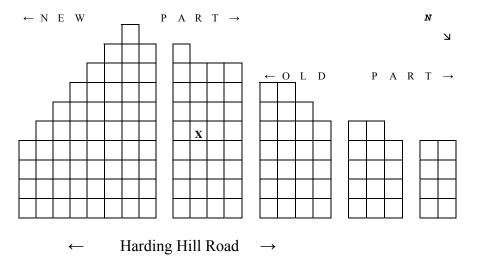
Source(s)

William H. Hoy, New Hampshire, PFC 1 Infantry, World War I, April 13, 1895 – June 12, 1970

ril 13, Military marker

Lot 50, \$25, issued to William H. Hoy, 18 June 1963 Lot 50, Flora E. Hoy, Dec. 24, 1963, age 64, cement vault, grave #2 William H. Hoy, June 14, 1970, age 75, cement vault, grave #3

Sunapee cemetery records, Deed book 2, cert 98 Sunapee cemetery records, South cemetery chart



South Cemetery Harding Hill Rd. Sunapee

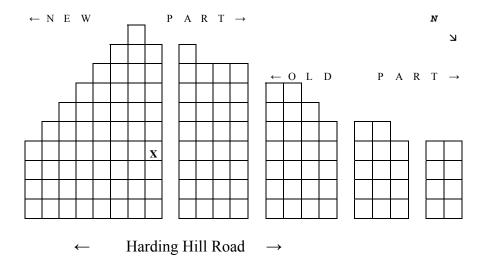


Owner of Record:	Unknown	
Lot Number:	45	
Grave Marker(s):	Memorial	
Other Marker(s):	Flat marker	

FRONT	BACK
George L. Hoy 1901 – 1979 Jeannette S. Hoy 1924 –	

Additional Information
Jean S. Hoy, 10/6/97, grave #2
George L. Hoy, Jan. 23, 1979, grave #4

Source(s)
Sunapee cemetery records, South cemetery chart



South Cemetery Harding Hill Rd. Sunapee



Owner of Record:	Unknown
Lot Number:	45
Grave Marker(s):	Memorial
Other Marker(s):	Flat marker
	-

FRONT	BACK
George L. Hoy 1901 – 1979 Jeannette S. Hoy 1924 –	

Additional Information
Jean S. Hoy, 10/6/97, grave #2
George L. Hoy, Jan. 23, 1979, grave #4

Source(s)
Sunapee cemetery records, South cemetery chart

→ N E W P A R T → N South Cemetery Harding Hill Rd. Sunapee

→ O L D P A R T → Approx. Grave Location Signified by "X"

← Harding Hill Road →

## HOY, William H.



Owner of Record: William H Hoy Lot Number: 50 10x16 Grave Marker(s): Memorial Corner markers (4) "H" Other Marker(s): Am. Legion flag holder

Military marker

**FRONT** BACK HOY 1896 William H. Hoy 1970 His wife 1900 Flora E. Rollins 1963

Military marker

Additional Information

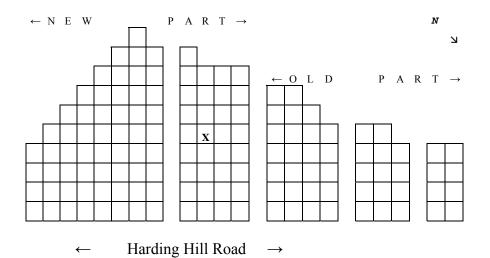
Source(s)

William H. Hoy, New Hampshire, PFC 1 Infantry, World War I, April 13,

1895 – June 12, 1970

Lot 50, \$25, issued to William H. Hoy, 18 June 1963 Lot 50, Flora E. Hoy, Dec. 24, 1963, age 64, cement vault, grave #2 William H. Hoy, June 14, 1970, age 75, cement vault, grave #3

Sunapee cemetery records, Deed book 2, cert 98 Sunapee cemetery records, South cemetery chart



South Cemetery Harding Hill Rd. Sunapee

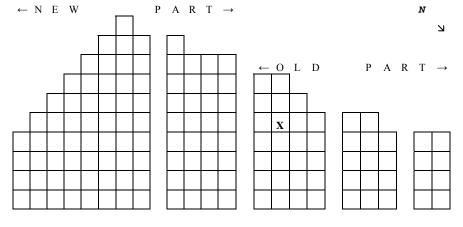
自然是自己的。 10. 10. 10. 10. 10. 10. 10. 10. 10. 10.
<b>经验证的证据的证据的证据的证据的证据的证据的证据的证据的证据的证据的证据的证据的证据</b>
位的企业的企业。 1000年,1000年,1000年,1000年,1000年,1000年,1000年,1000年,1000年,1000年,1000年,1000年,1000年,1000年,1000年,1000年,1000年,1000年,1
是 <b>为</b> 他的特别的,但是他们的一个一个一个一个一个一个一个一个一个一个一个一个一个一个一个一个一个一个一个
<b>公外加入的企业的</b>
是是一个人的一个人的一个人的一个人的一个人的一个人的一个人的一个人的一个人的一个人的
THE COMPANY OF THE PARTY OF THE
to Zhing From
大学 一般
STEER
the state of the s
selvanns d Marthag Ma
DIEDD.
是自己的 Light Light Light
ALLEN AND MANAGEMENT AND A SECOND OF THE SECOND ASSESSMENT AND ASSESSMENT ASSESSMENT AND ASSESSMENT ASSESSMENT ASSESSMENT AND ASSESSMENT ASSESSM
A STATE OF THE PARTY OF THE PAR
のでは、 は、 は、 は、 は、 は、 は、 は、 は、 は、
<b>计算是是是对于一个一个一个一个一个一个一个一个一个一个一个一个一个一个一个一个一个一个一个</b>
(10) (10) (10) (10) (10) (10) (10) (10)
<b>共主义是自己的</b>
<b>一种,一种是一种的一种,一种是一种的一种,</b>

Owner of Record:	Unknown
Lot Number:	Unknown
Grave Marker(s):	Headstone
Other Marker(s):	

FRONT BACK

Cora Estella
Daughter of
Sylvanus & Martha
Hurd
Died Oct. 5,
1879

Additional Information Source(s)



Approx. Grave Location Signified by "X"

Harding Hill Rd. Sunapee

South Cemetery

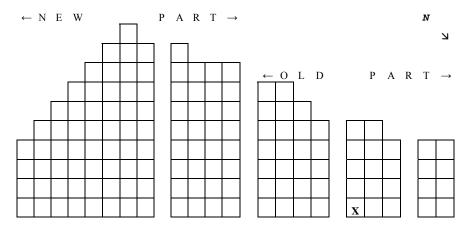
← Harding Hill Road

	THE STREET STREET
	DOLLY
	WIFE OF
	IRA HURD.
	DIED
W. A. Sal	MARCH 5, 1868.
	E. 68 yrs. 1 mo. 2 ds.
	THE PARTY OF THE P
1	
GAL SA	
	and phonor of the same of

Owner of Record:	Unknown
Lot Number:	Unknown
Grave Marker(s):	Headstone
Other Marker(s):	

Dolly
Wife of
Ira Hurd
Died
March 5, 1868
Age 68 years 1 month & 2 days

Additional Information Source(s)



← Harding Hill Road →

South Cemetery Harding Hill Rd. Sunapee

# HURD, Edith L.



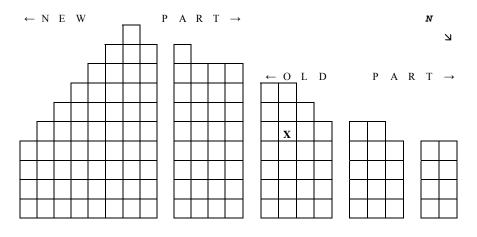
Owner of Record:	Unknown
Lot Number:	Unknown
Grave Marker(s):	Headstone
Other Merker(s):	
Other Marker(s):	
•	
•	

FRONT BACK

Edith Lessie
Twin daughter
Of Sylvanus & Martha
Hurd
Died Jan. 29, 1876
Age 1 year 11 months 23 days

Additional Information Source(s)

"And forbid them not." verse beneath age on marker



South Cemetery Harding Hill Rd. Sunapee

Approx. Grave Location Signified by "X"

← Harding Hill Road -

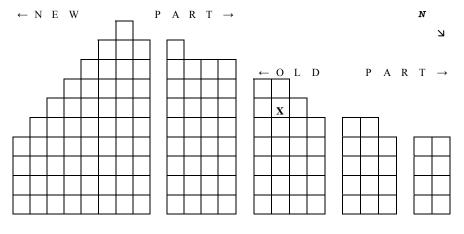
		- 1
	Sylvanus & Martha	a same
general s	HURD. died 0ct. 12, 1879,	
10 A 10 A	E.14 grs.2 ms.	
4.5	66.00	
	C. Co.	

Owner of Record:	Unknown
Lot Number:	Unknown
Grave Marker(s):	Headstone
Other Marker(s):	
	-

FRONT BACK

Edna A.
Daughter of
Sylvanus & Martha
Hurd
Died Oct. 12,
1879
Age 14 years 2 months

Additional Information Source(s)



South Cemetery Harding Hill Rd. Sunapee

Approx. Grave Location Signified by "X"

← Harding Hill Road

## HURD, Elmina J.



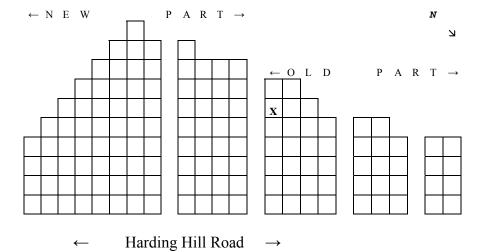
Owner of Record:	Unknown
Lot Number:	Unknown
Grave Marker(s):	Headstone
Other Marker(s):	

Elmina J. Hurd
Wife of
George E. Bailey
Died
Sept. 22, 1894
Age 37 years 12 days

Additional Information

Source(s)

"Yet again we hope to meet thee When the day of life is fled Then in Heaven with joy to greet thee Where no farewell tear is shed." verse beneath age on marker



South Cemetery Harding Hill Rd. Sunapee

## HURD, Ethel G.

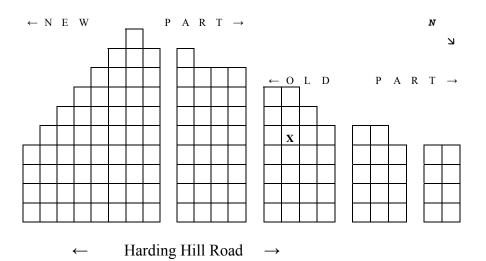


Owner of Record:	Unknown
Lot Number:	Unknown
Grave Marker(s):	Headstone
Other Marker(s):	

FRONT BACK Ethel Gracie Twin daughter Of Sylvanus & Martha Hurd Died Jan. 18, 1876 Age 1 year 11 months 12 days

Additional Information Source(s) verse beneath age on marker

"Suffer little children to Come with me."



South Cemetery Harding Hill Rd. Sunapee

# HURD, Francina L.

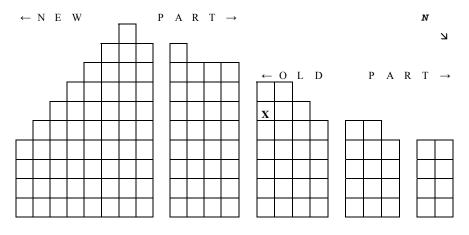


Owner of Record:	Unknown
Lot Number:	Unknown
Grave Marker(s):	Memorial
Other Marker(s):	

FRONT BACK

Francina L. Whitaker
Wife of
Ira S. Hurd
Died
Sept. 9, 1907
Age 42 years

Additional Information Source(s)



Harding Hill Rd. Sunapee

South Cemetery

Approx. Grave Location Signified by "X"

← Harding Hill Road

	GEORGE P PURO	20.00
0	DIED 1 April 20, 1882	
100 KO	E. Shires it do	Charles and
	<b>**</b>	
	er de la company	

Owner of Record:	Unknown
Lot Number:	Unknown
Grave Marker(s):	Headstone
Other Marker(s):	

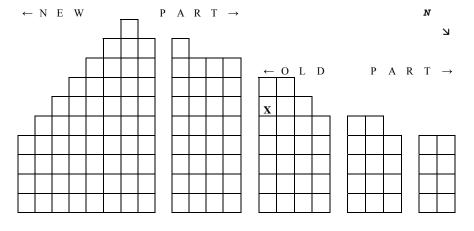
FRONT BACK

George P. Hurd
Died
April 20, 1882
Age 26 years 9 days

Additional Information Source(s)

"Farewell to meet again"

Verse beneath age on marker



Approx. Grave Location Signified by "X"

Harding Hill Rd. Sunapee

South Cemetery

← Harding Hill Road −

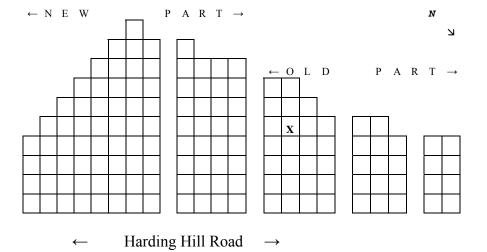


Owner of Record:	Unknown
Lot Number:	Unknown
Grave Marker(s):	Headstone
Other Merker(s):	
Other Marker(s):	
•	
•	

FRONT	BACK
Guy Odell Son of Sylvanus & Martha Hurd Died Apr. 24, 1878 Age 10 months	

Additional Information Source(s) verse beneath age on marker

"For of such is the Kingdom of heaven."



South Cemetery Harding Hill Rd. Sunapee

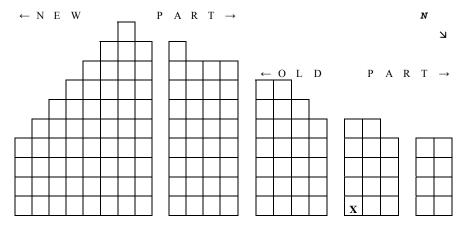
RA HURD	
JUNE 29, 1880.	2.14.1
R.Styrs.10 ms. & 21 ds.	
	A STATE OF

Owner of Record:	Unknown
Lot Number:	Unknown
Grave Marker(s):	Headstone
Other Marker(s):	

FRONT BACK

Ira Hurd
Died
June 29, 1880
Age 81 years 10 months
& 21 days

Additional Information Source(s)



South Cemetery Harding Hill Rd. Sunapee

Approx. Grave Location Signified by "X"

← Harding Hill Road −

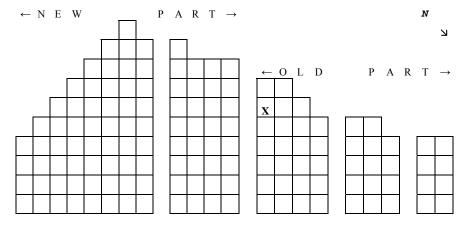
K	
	THE HARD
	prod Jan. 20, 1801.
-	E2Syrs
Carry L.	
	76-11

Owner of Record:	Unknown	
Lot Number:	Unknown	
Grave Marker(s):	Memorial	
Other Marker(s):		

FRONT BACK

Ira S. Hurd
Died
Jan. 29, 1891
Age 28 years

Additional Information Source(s)



South Cemetery Harding Hill Rd. Sunapee

Approx. Grave Location Signified by "X"

← Harding Hill Road →

## HURD, James B.

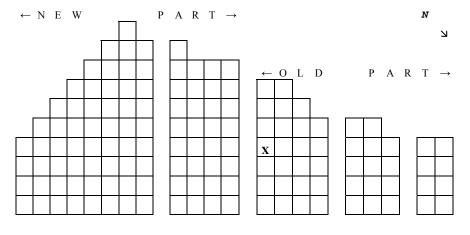


Owner of Record:	Unknown	
Lot Number:	Unknown	
Grave Marker(s):	Memorial (dual)	
Other Marker(s):		

FRONT BACK

Lucretia C. James B. Hurd
His wife
Sept. 15, 1825 Dec. 7, 1821
May 11, 1902 Apr. 16, 1901

Additional Information Source(s)



Approx. Grave Location Signified by "X"

Harding Hill Rd. Sunapee

South Cemetery

← Harding Hill Road −

# HURD, Lucretia C.

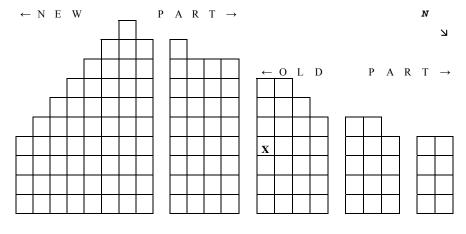


Owner of Record:	Unknown
Lot Number:	Unknown
Grave Marker(s):	Memorial (dual)
Other Marker(s):	

FRONT BACK

Lucretia C. James B. Hurd
His wife
Sept. 15, 1825 Dec. 7, 1821
May 11, 1902 Apr. 16, 1901

Additional Information Source(s)



South Cemetery Harding Hill Rd. Sunapee

Approx. Grave Location Signified by "X"

← Harding Hill Road →

## HURD, Martha A.



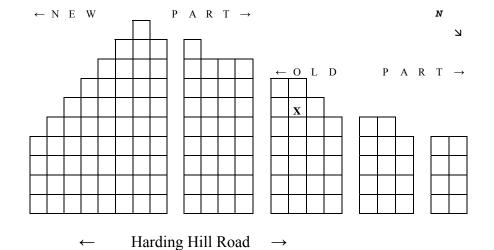
Owner of Record:	Unknown
Lot Number:	Unknown
Grave Marker(s):	Memorial (dual)
Other Marker(s):	

FRONT BACK

Sylvanus Hurd Martha A. Greeley
His wife

July 14, 1831 Aug. 25, 1835
July 14, 1902 July 28, 1913

Additional Information Source(s)
HURD At base of marker



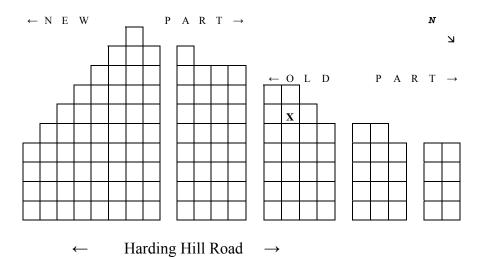
South Cemetery Harding Hill Rd. Sunapee

- 10 G	1	10
and a	COUNTY)	7
	Sylvanus & Martha. HURD, died Sept. 23.	No. 1466
	1879. .E.18 yr. 8 ws.	9
- Mr - 277		
A		
-	_00=	

Owner of Record:	Unknown
Lot Number:	Unknown
Grave Marker(s):	Headstone
04 M 1 ()	
Other Marker(s):	

Nellie A.
Daughter of
Sylvanus & Martha
Hurd
Died Sept. 23,
1879
Age 18 years 8 months

Additional Information Source(s)



South Cemetery Harding Hill Rd. Sunapee

## HURD, Phoebe



Owner of Record: Unknown

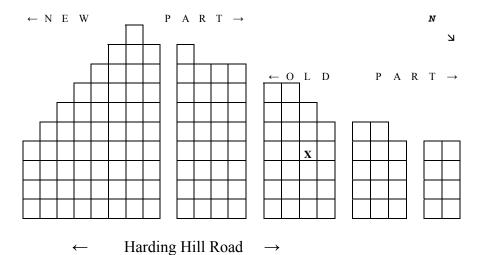
Lot Number: Unknown

Grave Marker(s): Memorial (dual)

Other Marker(s): VFW flag holder

Capt.
Charles Colburn
Died
Died
Dec. 30, 1865
Died Nov. 19, 1896
Age 71 years 1 month
Died
Age 94 years 7 months 26 days

Additional Information Source(s)



South Cemetery Harding Hill Rd. Sunapee

# **HURD**, Richard M

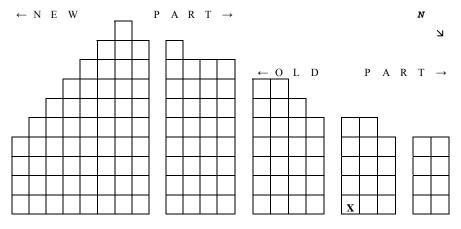
The second second
र वार्याका रा मध्या

Owner of Record:	Unknown
Lot Number:	Unknown
Grave Marker(s):	Headstone
Other Marker(s):	

FRONT BACK

Richard M. Hurd
Son [of Ira & Dolly]
Died
Aug. 22, 1863
Age 21 years

Additional Information Source(s)



← Harding Hill Road →

South Cemetery Harding Hill Rd. Sunapee

## **HURD**, Sylvanus



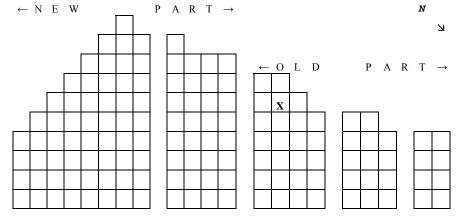
Owner of Record:	Unknown
Lot Number:	Unknown
Grave Marker(s):	Memorial (dual)
Other Marker(s):	

FRONT BACK

Sylvanus Hurd Martha A. Greeley
His wife

July 14, 1831 Aug. 25, 1835
July 14, 1902 July 28, 1913

Additional Information Source(s)
HURD At base of marker



Harding Hill Road —

South Cemetery Harding Hill Rd. Sunapee

## JOHNSON, Barbara J.



Owner of Record:

Lot Number: 20

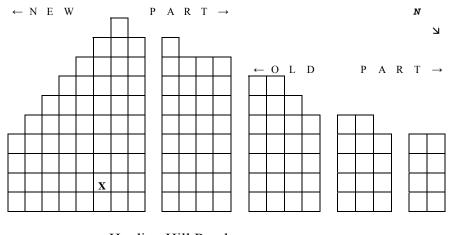
Grave Marker(s): Memorial, bench

Other Marker(s):

FRONT BACK

Cherished Mother
Barbara J. Johnson
Sept. 6, 1945 – Sept. 6, 2005

Additional Information Source(s)



← Harding Hill Road −

South Cemetery Harding Hill Rd. Sunapee

### JOHNSON, Charity A.

	Me and the second
200000000000000000000000000000000000000	
September 1	
A SHOULD STATE	
	100 000 000 000 000 000 000 000 000 000
	是有限的 · · · · · · · · · · · · · · · · · · ·
	GHARITTA
	Chamilt as ?
	WIFC OF
AN THE RESERVE	DAVID JOHNSON
***	and the state
自然位置图解	DEC. 12, 1868.
<b>运用也多为</b> 种	E. 57 yrs 5 mos 7 ds W
	dans done much est
A CONTRACTOR	
TO LIVE YEAR OF	- 1 miles
1	
Construction of the Construction	
传送公司	

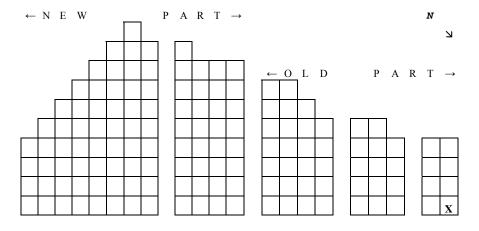
Owner of Record:	Unknown
Lot Number:	Unknown
Grave Marker(s):	Headstone
Other Marker(s):	

Charity A.
Wife of
David Johnson
Died
Dec. 12, 1868
Age 57 yrs. 5 mos. 7 days

Additional Information Source(s)

"Our dear mother"

Verse beneath age on marker



Harding Hill Road →

South Cemetery Harding Hill Rd. Sunapee

### JOHNSON, Charles E.

127	3389	
\$ 250	COMMERCES E	1000
	now we though	1
	NULL IS IST	ESPEN
	E. IS yes 7 mes I	
		1500

Owner of Record:	Unknown
Lot Number:	Unknown
Grave Marker(s):	Headstone
Other Marker(s):	
``	

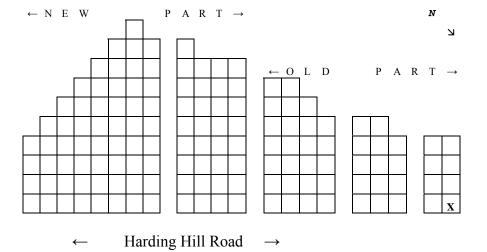
FRONT BACK

Charles E.
Son of
David & Charity A.
Johnson
Died
Nov. 18, 1873
Age 18 yrs 7 months 10 days

Additional Information Source(s)

"Shall we meet beyond the river"

Verse beneath age on marker



South Cemetery Harding Hill Rd. Sunapee

## JOHNSON, David



Owner of Record:	Unknown
Lot Number:	Unknown
Grave Marker(s):	Headstone
Other Marker(s):	

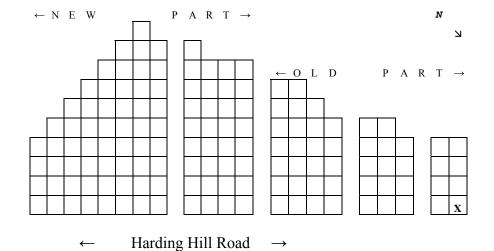
FRONT BACK

David Johnson
Died
Oct. 7, 1865
Age 58 yrs, 8 months 22 days

Additional Information Source(s)

"Asleep in Jesus"

Verse beneath age on marker



South Cemetery Harding Hill Rd. Sunapee

#### JOHNSON, James W.



Owner of Record: James W. Johnson Lot Number: 29 10x16 Grave Marker(s): Quartz stone Flat (3) Other Marker(s): Military VFW Flag holder

FRONT	BACK
JOHNSON	

Additional Information

Nathan, 1948 – 1966

Ruth P., 1910 - 1991

James W., 1912 – 1987

James W. Johnson, SGT US Army, World War II, Aug. 18, 1912 – Aug.

Lot 29, \$25, issued to James W. Johnson, 25 Oct. 1966

Lot 29, James W. Johnson, Aug. 16, 1987, grave #1

Ruth Johnson, Apr. 6, 1991, grave #2

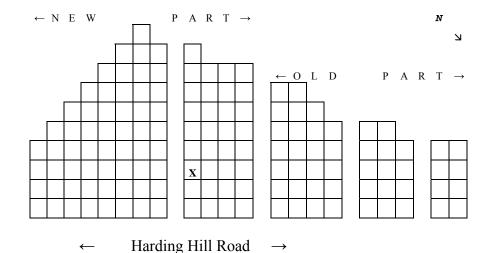
Nathan Johnson, Sept. 25, 1966, age 17, cement vault, grave #3

Source(s) Flat marker

Military marker

Sunapee cemetery records, Deed book 2, cert 113

Sunapee cemetery records, South cemetery chart



South Cemetery Harding Hill Rd. Sunapee

### JOHNSON, Moses H.

CIDSES ILS
LIBER III
May if & Charity A.
JOHNSON.
atea (Care)
NOV. 11, 1865.
E. 20 yrs 16 ds
Bearing to the three thing bear he to
market was a few order
The second second second
The state of the s
<b>这种情况是通过的企业的</b>

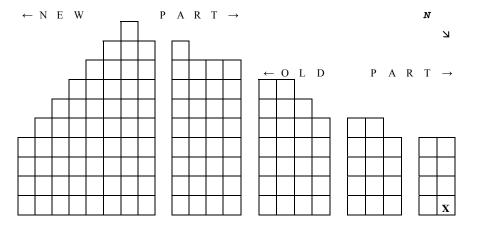
Owner of Record:	Unknown
Lot Number:	Unknown
Grave Marker(s):	Headstone
Other Marker(s):	

Moses H.
Son of
David & Charity A.
Johnson
Died
Nov. 11, 1865
Age 20 yrs 16 days

Additional Information Source(s)

"Dearest brother thou hast left us"

Verse beneath age on marker



South Cemetery Harding Hill Rd. Sunapee

Approx. Grave Location Signified by "X"

← Harding Hill Road

#### JOHNSON, Nathan



Owner of Record:

Lot Number:

Grave Marker(s):

Other Marker(s):

Flat (3)

Military

VFW Flag holder

FRONT	BACK
JOHNSON	

Additional Information

Source(s)

Nathan, 1948 – 1966 Ruth P., 1910 – 1991

James W., 1912 – 1987

James W. Johnson, SGT US Army, World War II, Aug. 18, 1912 – Aug. 16, 1987

Lot 29, \$25, issued to James W. Johnson, 25 Oct. 1966 Lot 29, James W. Johnson, Aug. 16, 1987, grave #1

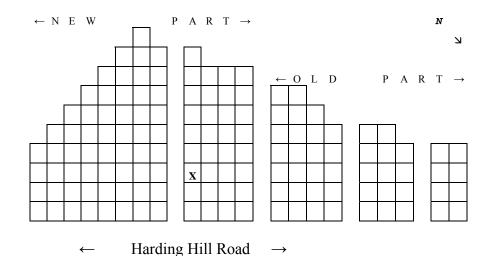
Ruth Johnson, Apr. 6, 1991, grave #2

Nathan Johnson, Sept. 25, 1966, age 17, cement vault, grave #3

Military marker

Flat marker

Sunapee cemetery records, Deed book 2, cert 113 Sunapee cemetery records, South cemetery chart



South Cemetery Harding Hill Rd. Sunapee

#### JOHNSON, Ruth P.



Owner of Record: James W. Johnson Lot Number: 29 10x16 Grave Marker(s): Quartz stone Flat (3) Other Marker(s): Military VFW Flag holder

FRONT	BACK
JOHNSON	

Additional Information

Source(s)

Nathan, 1948 – 1966 Ruth P., 1910 - 1991

James W., 1912 – 1987

James W. Johnson, SGT US Army, World War II, Aug. 18, 1912 – Aug.

Lot 29, \$25, issued to James W. Johnson, 25 Oct. 1966

Lot 29, James W. Johnson, Aug. 16, 1987, grave #1

Ruth Johnson, Apr. 6, 1991, grave #2

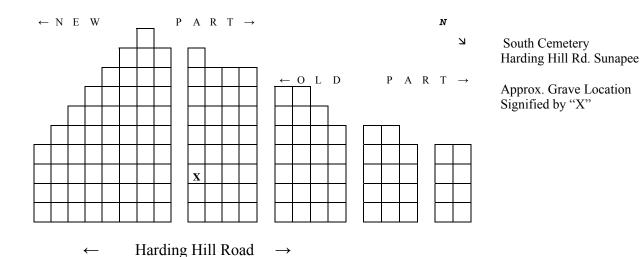
Nathan Johnson, Sept. 25, 1966, age 17, cement vault, grave #3

Military marker

Flat marker

Sunapee cemetery records, Deed book 2, cert 113

Sunapee cemetery records, South cemetery chart



### JOHNSON, Sarah



Owner of Record:	Unknown
Lot Number:	Unknown
Grave Marker(s):	Memorial
Other Marker(s):	Foot markers: JHB; SJB
	Headstone: Ervin A.

FRONT BACK

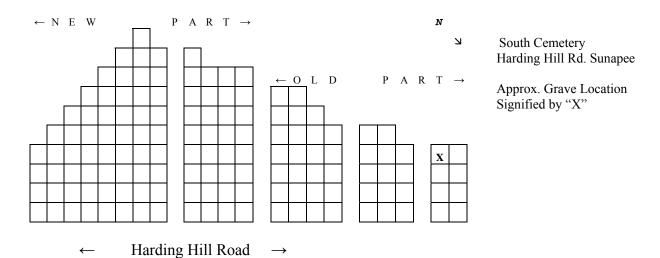
John H. Blaisdell
Sept. 26, 1829 – Dec. 18, 1865
Sarah Johnson
His wife
June 1, 1836 – Aug. 20, 1918
Their son
Ervin A.
Oct. 5, 1858 – Dec. 24, 1864

Additional Information

Source(s)

Ervin A., son of John H and Sarah Blaisdell, died Dec. 24, 1864, age 6 years, 2 months, 19 days

Additional marker



### **KENNEDY**, Marion

	ninini.	0.0
A.C.	1	
		and the same of th

Owner of Record:	Robert V. Kennedy
Lot Number:	21 10x15
Grave Marker(s):	[unmarked]
Other Marker(s):	

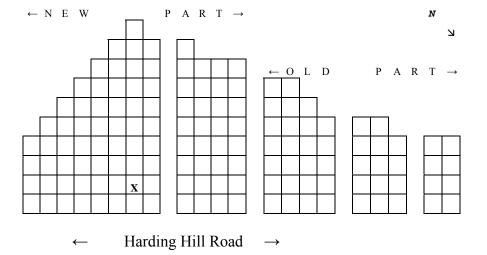
FRONT	BACK

#### Additional Information

Source(s)

Lot 21 issued to Robert V. Kennedy, 3/25/31 Robert Kennedy, May 6, 1972, age 71, cement vault, grave #1 Marion Kennedy, June 14, 1951, age 44, cement vault, gave#2 Sunapee cemetery records, Deed 17 Sunapee cemetery records, South cemetery chart

Note: Lot 21 is next to (westerly) the Huston Leone monument



South Cemetery Harding Hill Rd. Sunapee

### KENNEDY, Robert V.

	Tulnial of		7 3	NA.
C.	The Later of the L			
0.55				
		14		
Contract of				
* Pa				

Owner of Record:	Robert V. Kennedy
Lot Number:	21 10x15
Grave Marker(s):	[unmarked]
Other Marker(s):	

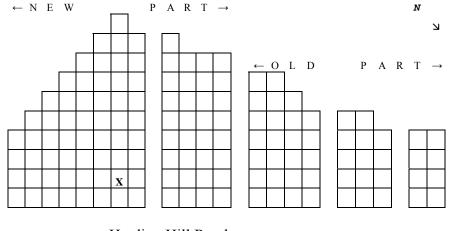
FRONT	BACK

#### Additional Information

Source(s)

Lot 21 issued to Robert V. Kennedy, 3/25/31 Robert Kennedy, May 6, 1972, age 71, cement vault, grave #1 Marion Kennedy, June 14, 1951, age 44, cement vault, gave#2 Sunapee cemetery records, Deed 17 Sunapee cemetery records, South cemetery chart

Note: Lot 21 is next to (westerly) the Huston Leone monument



South Cemetery Harding Hill Rd. Sunapee

Approx. Grave Location Signified by "X"

← Harding Hill Road −

### KIDDER, Harley N.



Owner of Record:

Lot Number: 72

Grave Marker(s): Memorial (slant)

Other Marker(s): Corner markers (1) "K"

FRONT BACK

Harley N. KIDDER

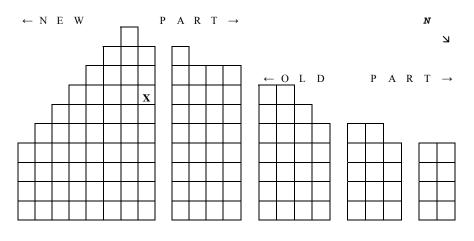
1875 – 1954

His wife

Linnie S.

1868 - 1952

Additional Information Source(s)



Signified by "X"

Approx. Grave Location

Harding Hill Rd. Sunapee

South Cemetery

← Harding Hill Road

### KIDDER, Linnie S.



Owner of Record:

Lot Number: 72

Grave Marker(s): Memorial (slant)

Other Marker(s): Corner markers (1) "K"

FRONT BACK

Harley N. KIDDER

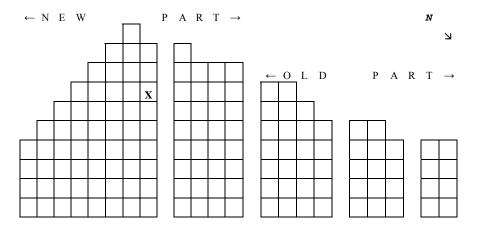
1875 – 1954

His wife

Linnie S.

1868 - 1952

Additional Information Source(s)



← Harding Hill Road →

South Cemetery Harding Hill Rd. Sunapee

### KROUSON, Julia



Owner of Record:

Lot Number:

Grave Marker(s):

Other Marker(s):

Military marker

VFW flag holder

FRONT BACK

**MELSON** 

 Julia Krouson
 Joseph Stanley

 Feb. 24, 1919
 May 15, 1918

 Dec. 4, 1999
 Jan. 31, 1986

Additional Information

Source(s)

Joseph S. Melson, CPL US Army, World War II, May 15, 1918 – Jan. 31, Military marker

Lot 34, \$200, issued to Julia Melson

Lot 34, Joseph S. Melson, Jan 31, 1986, cremation, grave #3

Sunapee cemetery records, Deed book 3, cert 262 Sunapee cemetery records, South cemetery chart

← NEW PART → South Cemetery Harding Hill Rd. Sunapee

Approx. Grave Location Signified by "X"

← Harding Hill Road →

### LAMSON, Emma J.



Owner of Record: Unknown
Lot Number: Unknown
Grave Marker(s): Memorial

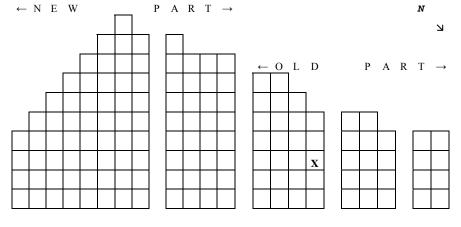
Other Marker(s): Corner markers: (2) "L"

FRONT BACK

Rufus E. Lamson
1868 –
His wife
Emma J. Messer
1867 - 1943

Additional Information Source(s)

I.O.O.F. symbol At top of marker



South Cemetery Harding Hill Rd. Sunapee

Approx. Grave Location Signified by "X"

← Harding Hill Road →

### LAMSON, Rufus E.



Owner of Record: Unknown
Lot Number: Unknown
Grave Marker(s): Memorial

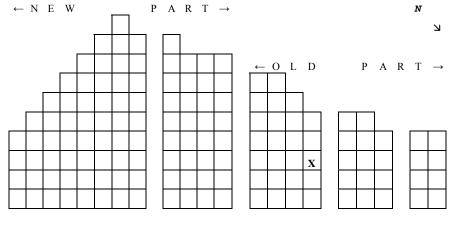
Other Marker(s): Corner markers: (2) "L"

FRONT BACK

Rufus E. Lamson
1868 –
His wife
Emma J. Messer
1867 - 1943

Additional Information Source(s)

I.O.O.F. symbol At top of marker



← Harding Hill Road →

South Cemetery Harding Hill Rd. Sunapee

		2
	-	Lest 的现在分
-	THE REAL PROPERTY.	1975年6月
CONTRACT OF THE PARTY OF		
STATE OF THE	Control of the last of the las	STATE OF THE PARTY
	LEAR	1000
200 DE		
		是是企业的
STATE OF THE PARTY		SOMEONE
	-	
10		
AND PROPERTY.		
	Salah Maria	
tro Constitution		A STATE OF THE PARTY OF THE PAR
Purple s	199	The sales and

Owner of Record:	Unknown	
Lot Number:	Unknown	
Grave Marker(s):	Memorial	
Other Marker(s):		

FRONT

BACK

Olen A. Lear

1844 – 1909

Lucinda M. Sargent his wife

1842 – 1864

Hannah Sargent his wife

1846 – 1866

Lydia M. Sargent his wife

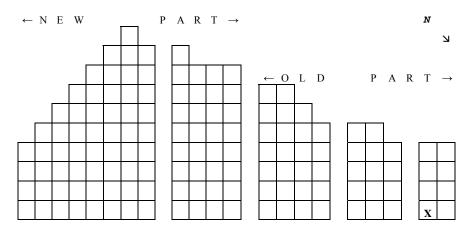
1853 – 1892

Alice M. daughter of

Olen and Lydia Lear

1874 - 1892

Additional Information Source(s)



South Cemetery Harding Hill Rd. Sunapee

Approx. Grave Location Signified by "X"

← Harding Hill Road -

#### LEAR, Annah L.



Owner of Record: Unknown

Lot Number: Unknown

Grave Marker(s): Monument

Other Marker(s): Foot markers: M Lear; J Lear;
P Crowell; R Crowell; A L Lear;

M V Lear; D J Lear

FRONT BACK

[west side]
Maj.
Joseph Lear
Died
Aug 19, 1867
Age 67 yrs, 9 months, 19 days
Mary Crowell
His wife died
April 28 1875
Age 75 yrs, 11 months, 26 days

[east side]
Martin V. Lear
Died
Jan. 14, 1890
Age 51 years 3 months
Annah L. Lear
Died
Jan 1, 1893
Age 50 yrs 4 months

Additional Information

Deane J. Lear, died Jan. 4, 1890, age 23 yrs, 6 months LEAR Peter Crowell, died Feb. 7, 1875, age 78; Rachel Angell, his wife, died

Nov. 26, 1887, age 77

CROWELL

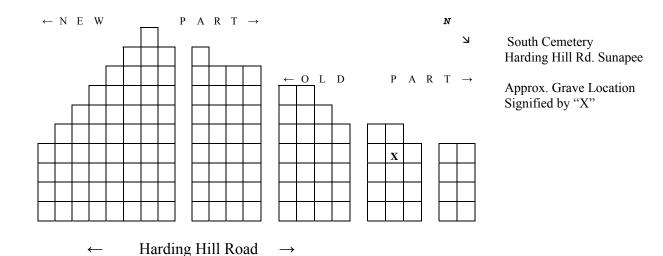
Mary, daughter of Joseph & Mary Lear, died Dec. 10, 1849, age 22

North side of monument At base of North side of monument

South side of monument

At base of South side of monument Separate small marker within grave area

Source(s)





Owner of Record:	Unknown
Lot Number:	Unknown
Grave Marker(s):	Monument
Other Marker(s):	
·	
•	

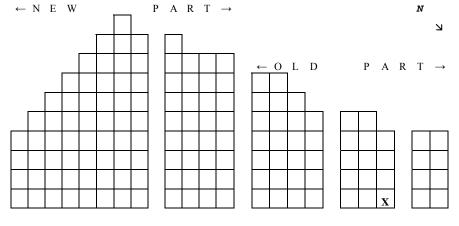
FRONT BACK

[west side]
Asahel Lear
June 27, 1806
Mar. 17, 1890
Betsey C.
His wife
Apr. 10, 1804
Oct. 14, 1898

Additional Information Source(s)

"LEAR"
Wilson E., son of A & B C Lear, Nov. 21, 1847 – Nov. 26, 1866

At base of marker
Written on the north side of marker



South Cemetery Harding Hill Rd. Sunapee

Approx. Grave Location Signified by "X"

← Harding Hill Road −

SAHEL TEAB DONE TABOR HAR TABOR BETSEV C. RIS WYS TAB ID 1804 OPE 14-1898	
(LEAR)	

Owner of Record:	Unknown
Lot Number:	Unknown
Grave Marker(s):	Monument
Other Marker(s):	
·	
•	

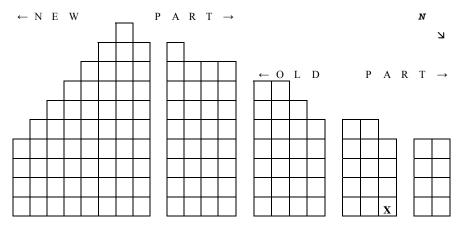
FRONT BACK

[west side]
Asahel Lear
June 27, 1806
Mar. 17, 1890
Betsey C.
His wife
Apr. 10, 1804
Oct. 14, 1898

Additional Information Source(s)

"LEAR"
Wilson E., son of A & B C Lear, Nov. 21, 1847 – Nov. 26, 1866

At base of marker
Written on the north side of marker



South Cemetery Harding Hill Rd. Sunapee

Approx. Grave Location Signified by "X"

← Harding Hill Road -

and the second s
AND AND THE PARTY OF THE PARTY
1000 1000 1000 1000 1000 1000 1000 100
Director de la laconación de la laconación de la laconación de laconación de la laconación de lacona
THE REAL PROPERTY AND A SECOND
<b>《中心》</b> 《日本日本日本日本》
The same of the sa
<b>建筑</b> (1) 建筑 (1) 20 (1) 20 (1) 20 (1) 20 (1) 20 (1) 20 (1) 20 (1) 20 (1) 20 (1) 20 (1) 20 (1) 20 (1) 20 (1) 20 (1) 20 (1) 20 (1) 20 (1) 20 (1) 20 (1) 20 (1) 20 (1) 20 (1) 20 (1) 20 (1) 20 (1) 20 (1) 20 (1) 20 (1) 20 (1) 20 (1) 20 (1) 20 (1) 20 (1) 20 (1) 20 (1) 20 (1) 20 (1) 20 (1) 20 (1) 20 (1) 20 (1) 20 (1) 20 (1) 20 (1) 20 (1) 20 (1) 20 (1) 20 (1) 20 (1) 20 (1) 20 (1) 20 (1) 20 (1) 20 (1) 20 (1) 20 (1) 20 (1) 20 (1) 20 (1) 20 (1) 20 (1) 20 (1) 20 (1) 20 (1) 20 (1) 20 (1) 20 (1) 20 (1) 20 (1) 20 (1) 20 (1) 20 (1) 20 (1) 20 (1) 20 (1) 20 (1) 20 (1) 20 (1) 20 (1) 20 (1) 20 (1) 20 (1) 20 (1) 20 (1) 20 (1) 20 (1) 20 (1) 20 (1) 20 (1) 20 (1) 20 (1) 20 (1) 20 (1) 20 (1) 20 (1) 20 (1) 20 (1) 20 (1) 20 (1) 20 (1) 20 (1) 20 (1) 20 (1) 20 (1) 20 (1) 20 (1) 20 (1) 20 (1) 20 (1) 20 (1) 20 (1) 20 (1) 20 (1) 20 (1) 20 (1) 20 (1) 20 (1) 20 (1) 20 (1) 20 (1) 20 (1) 20 (1) 20 (1) 20 (1) 20 (1) 20 (1) 20 (1) 20 (1) 20 (1) 20 (1) 20 (1) 20 (1) 20 (1) 20 (1) 20 (1) 20 (1) 20 (1) 20 (1) 20 (1) 20 (1) 20 (1) 20 (1) 20 (1) 20 (1) 20 (1) 20 (1) 20 (1) 20 (1) 20 (1) 20 (1) 20 (1) 20 (1) 20 (1) 20 (1) 20 (1) 20 (1) 20 (1) 20 (1) 20 (1) 20 (1) 20 (1) 20 (1) 20 (1) 20 (1) 20 (1) 20 (1) 20 (1) 20 (1) 20 (1) 20 (1) 20 (1) 20 (1) 20 (1) 20 (1) 20 (1) 20 (1) 20 (1) 20 (1) 20 (1) 20 (1) 20 (1) 20 (1) 20 (1) 20 (1) 20 (1) 20 (1) 20 (1) 20 (1) 20 (1) 20 (1) 20 (1) 20 (1) 20 (1) 20 (1) 20 (1) 20 (1) 20 (1) 20 (1) 20 (1) 20 (1) 20 (1) 20 (1) 20 (1) 20 (1) 20 (1) 20 (1) 20 (1) 20 (1) 20 (1) 20 (1) 20 (1) 20 (1) 20 (1) 20 (1) 20 (1) 20 (1) 20 (1) 20 (1) 20 (1) 20 (1) 20 (1) 20 (1) 20 (1) 20 (1) 20 (1) 20 (1) 20 (1) 20 (1) 20 (1) 20 (1) 20 (1) 20 (1) 20 (1) 20 (1) 20 (1) 20 (1) 20 (1) 20 (1) 20 (1) 20 (1) 20 (1) 20 (1) 20 (1) 20 (1) 20 (1) 20 (1) 20 (1) 20 (1) 20 (1) 20 (1) 20 (1) 20 (1) 20 (1) 20 (1) 20 (1) 20 (1) 20 (1) 20 (1) 20 (1) 20 (1) 20 (1) 20 (1) 20 (1) 20 (1) 20 (1) 20 (1) 20 (1) 20 (1) 20 (1) 20 (1) 20 (1) 20 (1) 20 (1) 20 (1) 20 (1) 20 (1) 20 (1) 20 (1) 20 (1) 20 (1) 20 (1) 20 (1) 20 (1) 20 (1) 20 (1) 20 (1) 20 (1) 20 (1) 20 (1) 20 (1)
1 0 010's 22 dis.
The second second
是一个一个一个一个一个一个一个一个一个一个一个一个一个一个一个一个一个一个一个
AND REAL PROPERTY OF THE PROPE
<b>《大学》</b>

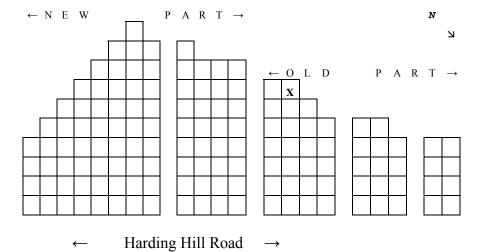
Owner of Record:	Unknown
Lot Number:	Unknown
Grave Marker(s):	Headstone
Other Marker(s):	

FRONT BACK

Charles A.
Son of
David L.&
Sarah C.
Lear
Died
Mar. 3, 1844
Age 6 months 12 days

Additional Information Source(s)

[marker leaning against back wall]



South Cemetery Harding Hill Rd. Sunapee

	+-	
	DAVID L.LEAR	
	1817 - 1863	
<b>《大学》为《古典》</b>	是一种 国际的 医人名德里克 经 计可能的	<b>是如此</b> 是

Owner of Record:	Unknown
Lot Number:	Unknown
Grave Marker(s):	Flat marker
Other Marker(s):	

FRONT	BACK
David L. Lear 1817 - 1862	
Additional Information	Source(s)

South Cemetery Harding Hill Rd. Sunapee



Owner of Record: Unknown

Lot Number: Unknown

Grave Marker(s): Monument

Other Marker(s): Foot markers: M Lear; J Lear;
P Crowell; R Crowell; A L Lear;

M V Lear; D J Lear

FRONT BACK

[west side]
Maj.
Joseph Lear
Died
Aug 19, 1867
Age 67 yrs, 9 months, 19 days
Mary Crowell
His wife died
April 28 1875
Age 75 yrs, 11 months, 26 days

[east side]
Martin V. Lear
Died
Jan. 14, 1890
Age 51 years 3 months
Annah L. Lear
Died
Jan 1, 1893
Age 50 yrs 4 months

Additional Information

Source(s)

Deane J. Lear, died Jan. 4, 1890, age 23 yrs, 6 months

LEAR

Peter Crowell, died Feb. 7, 1875, age 78; Rachel Angell, his wife, died

North side of monument

At base of North side of monument

South side of monument

Nov. 26, 1887, age 77

CDOWELL

Mary, daughter of Joseph & Mary Lear, died Dec. 10, 1849, age 22

At base of South side of monument Separate small marker within grave area

← N E W P A R T → South Cemetery Harding Hill Rd. Sunapee

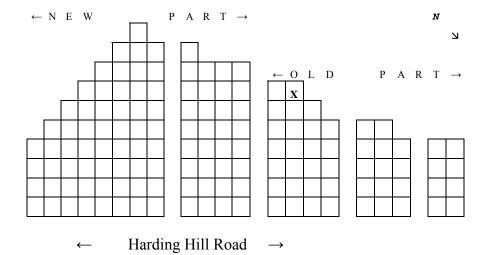
← O L D P A R T → Approx. Grave Location Signified by "X"

← Harding Hill Road →

מבר הברות	
7.500	
A STATE OF	
	A VIEW

Owner of Record:	Unknown
Lot Number:	Unknown
Grave Marker(s):	Headstone (small)
Other Marker(s):	

FRONT		BACK	
	onal Information		Source(s)
FLORENCE		Written atop marker	



South Cemetery Harding Hill Rd. Sunapee

## LEAR, Frank T.

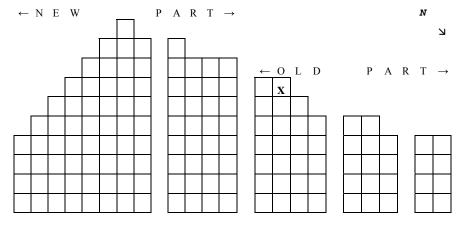
	2 2 2		The same of	All Parks
	- CONTRACTOR	A STATE OF STREET	HOC. 72.25	200000000
			147 6 78	
	2990	\$100 march 2000	Non-	
	- 10 E 18	2652459S.	A. C.	
	~ 4552 E		229AT	
	12000000		Marcon.	
	AMMENTS		20000	
S. C.	- NAMES OF THE PERSON NAME	<b>国际</b>	2280000	Allegar
	<ul> <li>IDERPTION</li> </ul>		SMESSES.	
And the second	20075 (33/2)	基本的数据	DESCRIPT.	
Angel Paris	THE REAL PROPERTY.		STATE OF THE PARTY	
Section 1	- HARRISTON		DOMESTIC:	14-m. 04.
	100000000		1000000	Same and the
	100000000	- 497	10000	
The second second second	10000553		00 MG 2	CONTRACTOR.
	100000000		600 March 1974	
Section for the Co	10 TO			
	- 10000000		5.70	20 THE
	2000000		3,513	
	5598			A 11 6 6 8
	600		100	
<b>公司</b>	1000		100	1000
	1000		10000	1000
S. Tanada and S. Carlotte			1000	572.26
	ALC: UNKNOWN			96052024
AND CONTRACTOR	4.0260000			TO 1500
	Name and Address of			VENTON CO.
25,7 (989)(8)				10000
(Approximation)	Million Co			2000
SENSON AND				No. of the last
				ALC: NEC
Allien Ass				180
HAT STORES				<b>100</b> 000 000
DEPARTMENT			11 20	NAMES OF
A (2000)	The state of the		STATE OF THE	NAME OF STREET
CF-51 + 34	Property of the		V-1344	3 Table 1
2000			200 Z 10	
OF MACHINES	STOREST COM	SECTION SECTION	Street Control	TESTINE IN CO.

Owner of Record:	Unknown	
Lot Number:	Unknown	
Grave Marker(s):	Headstone	
Other Marker(s):		

FRONT BACK

Frank T. Lear
1852 - 1941

Additional Information Source(s)



South Cemetery Harding Hill Rd. Sunapee

Approx. Grave Location Signified by "X"

← Harding Hill Road →

1-6			o little	
		1	4	
			Andrew S	
				1,50
			1.39	
气			THE REAL PROPERTY.	
E 20		-		
	€.,	67.53		
			4	
	100			

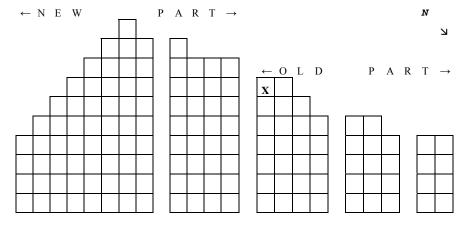
Owner of Record:	Unknown
Lot Number:	Unknown
Grave Marker(s):	Headstone
Other Marker(s):	
·	

FRONT BACK

George E. Lear
1849 - 1933

Additional Information Source(s)

FATHER On top of marker



South Cemetery Harding Hill Rd. Sunapee

Approx. Grave Location Signified by "X"

← Harding Hill Road →

		2
		· 1000000000000000000000000000000000000
wid	CEAR	
	A Newson	Land And
1		
	Post.	Market Market

Owner of Record:	Unknown
Lot Number:	Unknown
Grave Marker(s):	Memorial
Other Marker(s):	
, ,	

FRONT

Olen A. Lear

1844 – 1909

Lucinda M. Sargent his wife

1842 – 1864

Hannah Sargent his wife

1846 – 1866

Lydia M. Sargent his wife

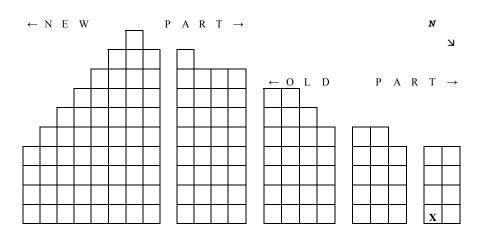
1853 – 1892

Alice M. daughter of

Olen and Lydia Lear

1874 - 1892

Additional Information Source(s)



← Harding Hill Road —

South Cemetery Harding Hill Rd. Sunapee



Owner of Record: Unknown Lot Number: Unknown Grave Marker(s): Monument

Foot markers: M Lear; J Lear; Other Marker(s): P Crowell; R Crowell; A L Lear;

M V Lear; D J Lear

**FRONT BACK** 

[west side] Maj. Joseph Lear Died Aug 19, 1867 Age 67 yrs, 9 months, 19 days Mary Crowell His wife died April 28 1875 Age 75 yrs, 11 months, 26 days

[east side] Martin V. Lear Died Jan. 14, 1890 Age 51 years 3 months Annah L. Lear Died Jan 1, 1893 Age 50 yrs 4 months

Additional Information

Deane J. Lear, died Jan. 4, 1890, age 23 yrs, 6 months

Peter Crowell, died Feb. 7, 1875, age 78; Rachel Angell, his wife, died Nov. 26, 1887, age 77

Mary, daughter of Joseph & Mary Lear, died Dec. 10, 1849, age 22

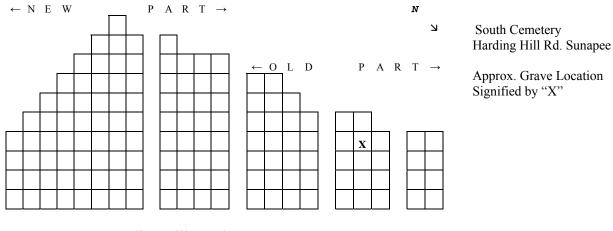
Source(s)

North side of monument

At base of North side of monument

South side of monument

At base of South side of monument Separate small marker within grave area



Harding Hill Road

More error on	MT	
12		
- 1 1 1 1 1 1 1 1 1 1 1 1 1 1 1 1 1 1 1	Mark .	Willers C.
A many		
A STATE OF THE STATE OF	School manner	130
and the second second	Service Control of the Control of th	1986
A STATE OF THE STA		
	AND STREET, ST	
100		
		A STATE OF THE PARTY OF THE PAR
CONTRACTOR OF THE PARTY OF THE		000000000000000000000000000000000000000
		to the second
		25.00
		THE STATE OF
大田 一日 大田 大田	and the second	
		CONTRACTOR OF THE PARTY.
		10000000
	Petrone Color and	IN AUTOMOTIVE CO.
		No. of the last of
<b>2000年</b>		
		\$35 P
	700-200-00-00	
		CONTRACTOR OF THE
	5. V. Salk (1953)	STATE OF THE STATE
<b>国际公司</b>	The state of the s	

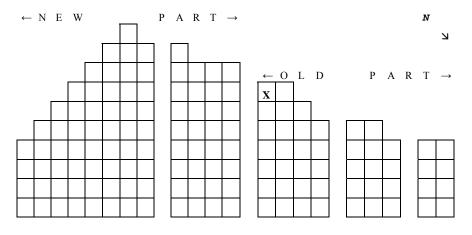
Owner of Record:	Unknown
Lot Number:	Unknown
Grave Marker(s):	Headstone
Other Marker(s):	

FRONT BACK

Lizzie M. Angell
Wife of
George E. Lear
Died
Mar. 20, 1895
Age 42 yrs, 1 month, 3 days

Additional Information Source(s)

MOTHER On top of marker



← Harding Hill Road →

South Cemetery Harding Hill Rd. Sunapee

### LEAR, Lucinda M.



Owner of Record:	Unknown
Lot Number:	Unknown
Grave Marker(s):	Memorial
Other Marker(s):	

FRONT

Olen A. Lear

1844 – 1909

Lucinda M. Sargent his wife

1842 – 1864

Hannah Sargent his wife

1846 – 1866

Lydia M. Sargent his wife

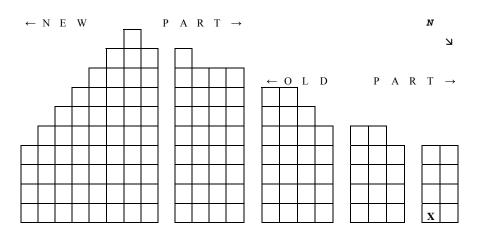
1853 – 1892

Alice M. daughter of

Olen and Lydia Lear

1874 - 1892

Additional Information Source(s)



South Cemetery

Harding Hill Rd. Sunapee

Approx. Grave Location Signified by "X"

← Harding Hill Road

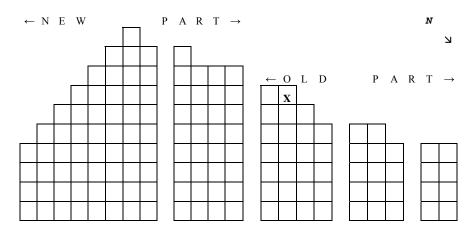
# LEAR, Luthera C.



Owner of Record:	Unknown
Lot Number:	Unknown
Grave Marker(s):	Headstone
Other Marker(s):	

FRONT	BACK
Luthera C. Bent Wife of Frank T. Lear 1851 - 1918	

Additional Information Source(s)



South Cemetery Harding Hill Rd. Sunapee

Approx. Grave Location Signified by "X"

← Harding Hill Road →

	2
	Less the land
LEAR	
	10 m
	je.
	Washer W.

Owner of Record:	Unknown
Lot Number:	Unknown
Grave Marker(s):	Memorial
Other Marker(s):	
	-

FRONT

Olen A. Lear

1844 – 1909

Lucinda M. Sargent his wife

1842 – 1864

Hannah Sargent his wife

1846 – 1866

Lydia M. Sargent his wife

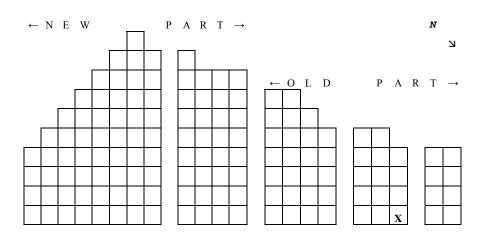
1853 – 1892

Alice M. daughter of

Olen and Lydia Lear

1874 - 1892

Additional Information Source(s)



South Cemetery Harding Hill Rd. Sunapee

Approx. Grave Location Signified by "X"

← Harding Hill Road -

#### LEAR, Martin V.



Owner of Record: Unknown

Lot Number: Unknown

Grave Marker(s): Monument

Other Marker(s): Foot markers: M Lear; J Lear;
P Crowell; R Crowell; A L Lear;

M V Lear; D J Lear

FRONT BACK

[west side]
Maj.
Joseph Lear
Died
Aug 19, 1867
Age 67 yrs, 9 months, 19 days
Mary Crowell
His wife died
April 28 1875
Age 75 yrs, 11 months, 26 days

[east side]
Martin V. Lear
Died
Jan. 14, 1890
Age 51 years 3 months
Annah L. Lear
Died
Jan 1, 1893
Age 50 yrs 4 months

Additional Information

Source(s)

Deane J. Lear, died Jan. 4, 1890, age 23 yrs, 6 months

LEAR

Peter Crowell, died Feb. 7, 1875, age 78; Rachel Angell, his wife, died

North side of monument

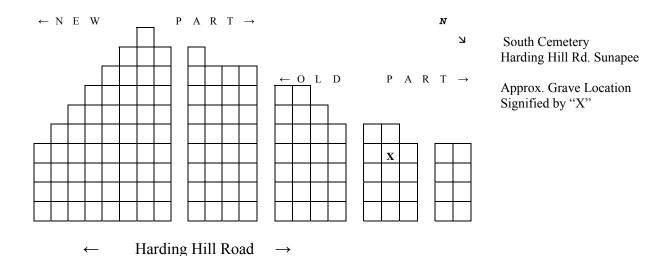
At base of North side of monument

South side of monument

Nov. 26, 1887, age 77

CROWELL At base of South side of monument
Mary, daughter of Joseph & Mary Lear, died Dec. 10, 1849, age 22

At base of South side of monument
Separate small marker within grave area





Owner of Record: Unknown Lot Number: Unknown Grave Marker(s): Monument

Foot markers: M Lear; J Lear; Other Marker(s):

P Crowell; R Crowell; A L Lear;

M V Lear; D J Lear

**FRONT BACK** 

[west side] Maj. Joseph Lear Died Aug 19, 1867 Age 67 yrs, 9 months, 19 days Mary Crowell His wife died April 28 1875 Age 75 yrs, 11 months, 26 days

[east side] Martin V. Lear Died Jan. 14, 1890 Age 51 years 3 months Annah L. Lear Died Jan 1, 1893 Age 50 yrs 4 months

Additional Information

Source(s)

Deane J. Lear, died Jan. 4, 1890, age 23 yrs, 6 months

Peter Crowell, died Feb. 7, 1875, age 78; Rachel Angell, his wife, died Nov. 26, 1887, age 77

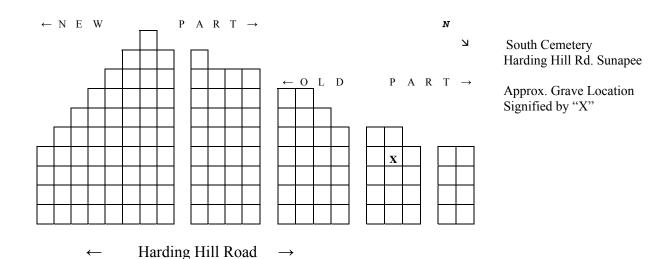
Mary, daughter of Joseph & Mary Lear, died Dec. 10, 1849, age 22

North side of monument

At base of North side of monument

South side of monument

At base of South side of monument Separate small marker within grave area





Owner of Record: Unknown Lot Number: Unknown Grave Marker(s): Monument

Foot markers: M Lear; J Lear; Other Marker(s): P Crowell; R Crowell; A L Lear;

M V Lear; D J Lear

**FRONT BACK** 

[west side] Maj. Joseph Lear Died Aug 19, 1867 Age 67 yrs, 9 months, 19 days Mary Crowell His wife died April 28 1875 Age 75 yrs, 11 months, 26 days

[east side] Martin V. Lear Died Jan. 14, 1890 Age 51 years 3 months Annah L. Lear Died Jan 1, 1893 Age 50 yrs 4 months

Additional Information

Source(s)

Deane J. Lear, died Jan. 4, 1890, age 23 yrs, 6 months

Peter Crowell, died Feb. 7, 1875, age 78; Rachel Angell, his wife, died Nov. 26, 1887, age 77

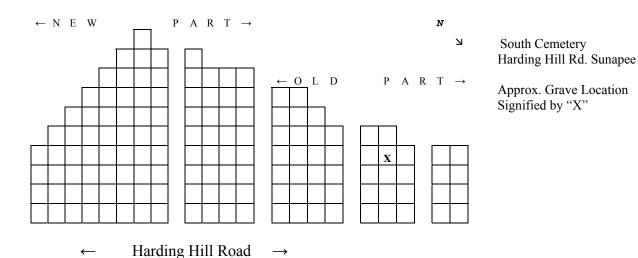
Mary, daughter of Joseph & Mary Lear, died Dec. 10, 1849, age 22

North side of monument

At base of North side of monument

South side of monument

At base of South side of monument Separate small marker within grave area





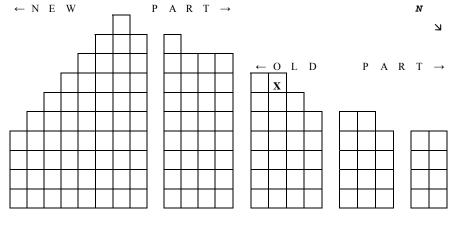
Owner of Record:	Unknown
Lot Number:	Unknown
Grave Marker(s):	Headstone
Other Marker(s):	

FRONT BACK

Mary E. Babb
Wife of
Frank T. Lear
Died
Oct. 13, 1881
Age 27 years, 7 months, 9 days

Additional Information Source(s)

At Rest
Illegible 4-line verse Beneath age on marker



South Cemetery Harding Hill Rd. Sunapee

Approx. Grave Location Signified by "X"

← Harding Hill Road

		2
	-	Lest 的现在分
-	THE REAL PROPERTY.	1975年6月
CONTRACT OF THE PARTY OF		
STATE OF THE	Control of the last of the las	STATE OF THE PARTY
	LEAR	1000
200 DE		
		是是企业的
STATE OF THE PARTY		SOMEONE
	-	
10		
AND PROPERTY.		
	Section 1	
tro Constitution		A STATE OF THE PARTY OF THE PAR
Purple s	199	The sales and

Owner of Record:	Unknown
Lot Number:	Unknown
Grave Marker(s):	Memorial
Other Marker(s):	
	-

FRONT

BACK

Olen A. Lear

1844 – 1909

Lucinda M. Sargent his wife

1842 – 1864

Hannah Sargent his wife

1846 – 1866

Lydia M. Sargent his wife


1853 – 1892

Alice M. daughter of

Olen and Lydia Lear

1874 - 1892

Additional Information Source(s)



← Harding Hill Road →

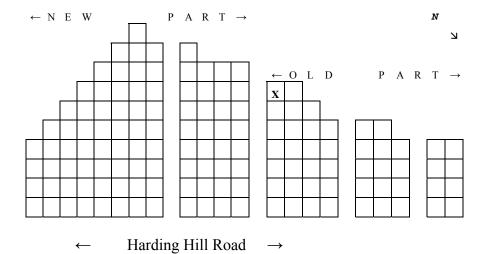
South Cemetery Harding Hill Rd. Sunapee

		3.
		<b>9</b>
	The same	
1/1/10	HIS WIFE	
	HIS WITE SARAH C. SHEPAR 1821 A - 1906	<b>非关系</b> 列
	5.28.38.38	A
		· 图像中心图

Owner of Record:	Unknown
Lot Number:	Unknown
Grave Marker(s):	Flat marker
Other Marker(s):	

FRONT	BACK
His wife Sarah C. Shepard 1821 - 1906	

Additional Information Source(s)



South Cemetery Harding Hill Rd. Sunapee

CONTRACTOR OF THE PROPERTY OF
THE RESERVE OF THE PARTY OF THE
Control of the Contro
CONTROL OF THE PARTY OF THE PAR
Control of the Contro
WILEDE C. LEGE
TO THE REAL PROPERTY AND ADDRESS OF THE PARTY
To store
Isahel a Bersey
LEAR
10 mil Nov. 26, 1866.
B. 19 y 11 meanle
The state of the s
是在1000mm (1000mm) (1
AND DESCRIPTION OF THE PERSON
CATHER STORY OF THE STORY OF TH
AND AND THE PROPERTY OF THE PR
是是10年的10年的10年的10年的10年的10年的10年的10年的10年的10年的

Owner of Record:	Unknown	
Lot Number:	Unknown	
Grave Marker(s):	Headstone	
Other Marker(s):		
	<u> </u>	

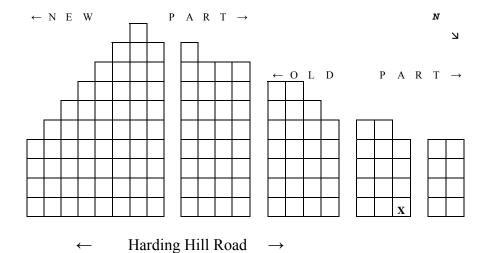
FRONT	BACK
Wilson E. Lear	
Son of	
Asahel & Betsey	
Lear	
Died Nov. 26, 1866	
Age 19 years 11 months 5 days	

"Gone, Gone loved one gone from our home God hath recalled thee in thy youthful bloom Deaths icy fingers rest upon thee now Still beauty lingers on thy pallid brow."

Additional Information

Verse beneath age on marker

Source(s)



South Cemetery Harding Hill Rd. Sunapee

#### LEONE, Annie G.



Owner of Record: Huston L. Leone

Lot Number: 8, 10x15

Grave Marker(s): Memorial

Other Marker(s): Foot markers (4): mother; father;

Annie; Edith

FRONT BACK

LEONE [at base]

Huston L. Leone
Aug. 16, 1880 – Nov. 23, 1963
Mabel McKenzie
His wife
Apr. 6, 1880 – Dec. 17, 1918
Annie G. MacArthur
Dec. 27, 1881 – June 13, 1969
Edith L. Leone
Daughter
Sept. 15, 1908 – Nov. 8, 1993

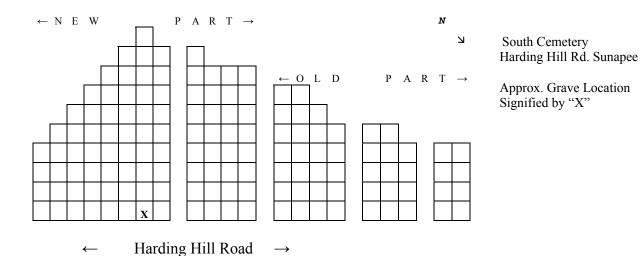
Additional Information

Source(s)

Lot #8, \$12, issued to Huston L. Leone, 10 Feb. 1919 Lot 8, Huston L. Leone, Nov, 26, 1963, age 83, cement vault, grave #1 Edith L. Leone, cremation, 11/9/93, grave #2

A. G. Leone, June 16, 1969, age 87, cement vault, grave #4

Sunapee cemetery records, Deed book 1 cert 10 Sunapee cemetery records, South cemetery chart



#### LEONE, Edith L.



Owner of Record: Huston L. Leone

Lot Number: 8, 10x15

Grave Marker(s): Memorial

Other Marker(s): Foot markers (4): mother; father;

Annie; Edith

FRONT BACK

LEONE [at base]

Huston L. Leone
Aug. 16, 1880 – Nov. 23, 1963
Mabel McKenzie
His wife
Apr. 6, 1880 – Dec. 17, 1918
Annie G. MacArthur
Dec. 27, 1881 – June 13, 1969
Edith L. Leone
Daughter
Sept. 15, 1908 – Nov. 8, 1993

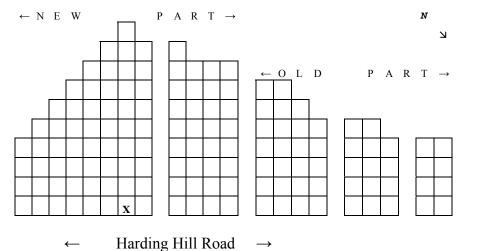
Additional Information

Source(s)

Lot #8, \$12, issued to Huston L. Leone, 10 Feb. 1919 Lot 8, Huston L. Leone, Nov, 26, 1963, age 83, cement vault, grave #1 Edith L. Leone, cremation, 11/9/93, grave #2

A. G. Leone, June 16, 1969, age 87, cement vault, grave #4

Sunapee cemetery records, Deed book 1 cert 10 Sunapee cemetery records, South cemetery chart



South Cemetery Harding Hill Rd. Sunapee

#### LEONE, Huston L.



Owner of Record: Huston L. Leone

Lot Number: 8, 10x15

Grave Marker(s): Memorial

Other Marker(s): Foot markers (4): mother; father;

Annie; Edith

FRONT BACK

LEONE [at base]

Huston L. Leone
Aug. 16, 1880 – Nov. 23, 1963
Mabel McKenzie
His wife
Apr. 6, 1880 – Dec. 17, 1918
Annie G. MacArthur
Dec. 27, 1881 – June 13, 1969
Edith L. Leone
Daughter
Sept. 15, 1908 – Nov. 8, 1993

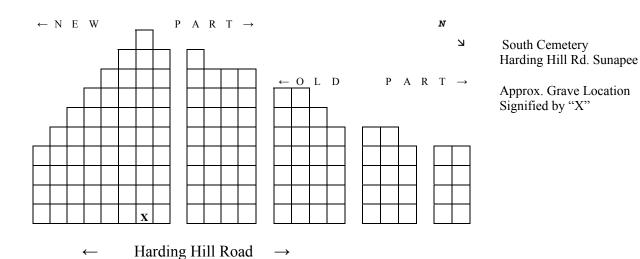
Additional Information

Source(s)

Lot #8, \$12, issued to Huston L. Leone, 10 Feb. 1919 Lot 8, Huston L. Leone, Nov, 26, 1963, age 83, cement vault, grave #1 Edith L. Leone, cremation, 11/9/93, grave #2

A. G. Leone, June 16, 1969, age 87, cement vault, grave #4

Sunapee cemetery records, Deed book 1 cert 10 Sunapee cemetery records, South cemetery chart



#### LEONE, Mabel



Owner of Record: Huston L. Leone

Lot Number: 8, 10x15

Grave Marker(s): Memorial

Other Marker(s): Foot markers (4): mother; father;

Annie; Edith

FRONT BACK

LEONE [at base]

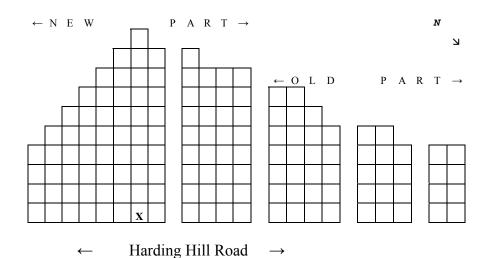
Huston L. Leone
Aug. 16, 1880 – Nov. 23, 1963
Mabel McKenzie
His wife
Apr. 6, 1880 – Dec. 17, 1918
Annie G. MacArthur
Dec. 27, 1881 – June 13, 1969
Edith L. Leone
Daughter
Sept. 15, 1908 – Nov. 8, 1993

Additional Information

Source(s)

Lot #8, \$12, issued to Huston L. Leone, 10 Feb. 1919 Lot 8, Huston L. Leone, Nov, 26, 1963, age 83, cement vault, grave #1 Edith L. Leone, cremation, 11/9/93, grave #2 Sunapee cemetery records, Deed book 1 cert 10 Sunapee cemetery records, South cemetery chart

A. G. Leone, June 16, 1969, age 87, cement vault, grave #4



South Cemetery Harding Hill Rd. Sunapee

### LEPORE, Virginia C.



Owner of Record:	Virginia & John Molloy
Lot Number:	42
Grave Marker(s):	Memorial
Other Marker(s):	

FRONT BACK

MOLLOY

John P.

Mar. 3, 1942 – Sept. 29, 1995

His wife

Virginia "Jean" C. Lepore

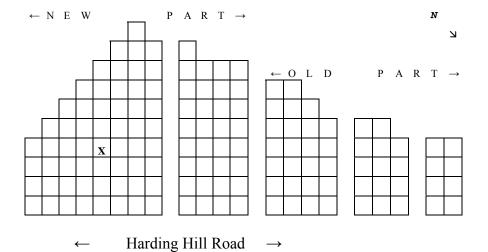
Jan. 26 1943 –

Additional Information

Source(s)
Written beneath name on front of marker

"A life that touches the hearts Of others goes on forever" Lot 42, \$600, issued to Virginia & John Molloy, 9/27/95 Lot 42, John P. Molloy, 9/29/95, grave #1

Sunapee cemetery records, Deed book 4, cert 337 Sunapee cemetery records, South cemetery chart



South Cemetery Harding Hill Rd. Sunapee



Owner of Record:
Lot Number:
Grave Marker(s):

Corner (2) "W"

Corner (2) "W"

FRONT BACK

Kenneth W. Warner

1916 – 1981

His wife

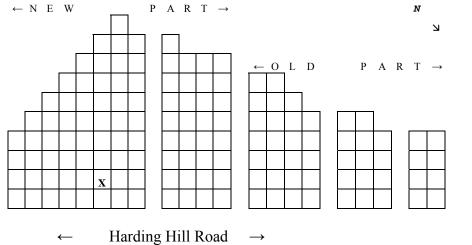
Helen I. Lovig

1914 – 2005

#### Additional Information

Source(s)

Lot 20, graves 3&4, \$50, issued to Kenneth & Helen Warner Lot 20, Helen Warner, April 20, 2005, grave #3 Kenneth W. Warner, Dec. 14, 1981, grave #4 Sunapee cemetery records, Deed book 3, cert 342 Sunapee cemetery records, South cemetery chart



South Cemetery Harding Hill Rd. Sunapee

### LUBRANO, Mark A.



Owner of Record:
Lot Number:
Grave Marker(s):

Other Marker(s):

Louis Lubrano

43 grave 2

Flat, military

VFW Flag holder

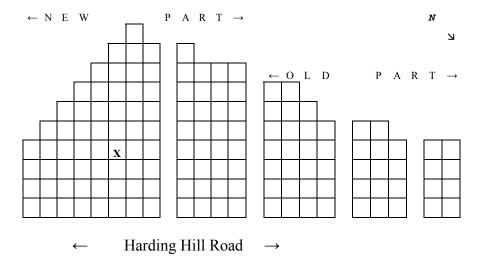
FRONT BACK

Mark A. Lubrano
AT2 US Navy
Jan. 14, 1959 – Jul 31, 1983

Additional Information

Source(s)

Lot 43, \$25, issued to Louis Lubrano 1983 Lot 43, grave 2, Mark Allen Lubrano, July 31, 1983 Sunapee cemetery records, Deed book 3, cert 233 Sunapee cemetery records, South cemetery chart



South Cemetery Harding Hill Rd. Sunapee