SOUTH CEMETERY

Introductory Notes

WHO: This grouping

This grouping covers those individuals (last names C thru G) whose names are recorded, from grave markers, prior transcription efforts or town records, as being buried in the South Cemetery in Sunapee.

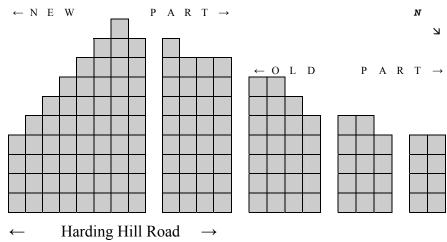
• Information is presented alphabetically, by last name, and entries include both married and maiden names, if known.

WHAT:

Each entry includes a picture, cemetery chart, inscriptions for all known marker types (memorial, locational, corner, etc), and any additional information available from town or gravesite records.

WHERE: Entries are provided for current markers in the shaded section shown.

South Cemetery, Harding Hill Rd. Sunapee



WHEN: Information is current as of 18 June 2007.

WHY:

This work is presented to the town of Sunapee, NH for the benefit of genealogists and others seeking detailed information regarding Sunapee burials at this location.

NOTE:

The following 11 individuals are identified either within the Sunapee Town Report for the years listed or within Sunapee Cemetery Transcriptions by Ethel Norris as buried within this cemetery. Neither markers nor locational information have been found regarding these burials and, as a result, entries for these individuals are **not** included in this grouping.

Researchers are urged to review the transcription information recorded by both Ethel Norris (ca. 1918, with additional genealogical information) and Joseph Hill (1989) also available at the Abbott Library, Sunapee.

- 1944 Infant Dodge
- 1944 Cynthia Blaisdell
- 1945 Stephen L. Colby
- 1947 Hattie E. Abigail
- 1952 Elijah Carter
- 1972 Amy Wiggins
- Florence Babb
- Hannah S. Currier, died May 6 1841, age 11 years
- Safford D. Dodge, died April 11, 1850, age 28 days
- Lillis J. Greely, died July 7, 1864, age 2 years 5 months
- Ralph Greeley

Karl R. Jonas Sunapee, NH 18 June, 2007

CARON, Robert G.



Owner of Record:

Lot Number:

Grave Marker(s):

Other Marker(s):

VFW flag holder

Military marker

FRONT BACK

Robert G. Caron, Jr.
Born Mar. 21, 1955
Died Feb. 10, 1995

Additional Information

Source(s)

Forever in our hearts Robert G. Caron, Jr., PV 1 USA Army, Vietnam, Mar. 21, 1955 – Feb. 10,

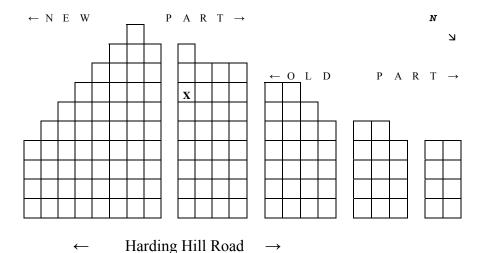
1995

Lot #71, grave 3, \$150. issued to Jeanette Ingalls, 5/19/95

Lot 71, Robert G. Caron, cremation 2/10/95

Above name on marker Military marker

Sunapee cemetery records Deed book 4, cert 334 Sunapee cemetery records, South cemetery chart



South Cemetery Harding Hill Rd. Sunapee

CARON, Rodney J.



Owner of Record:	71
Lot Number:	71 grave #4
Grave Marker(s):	Memorial
Other Marker(s):	

FRONT BACK

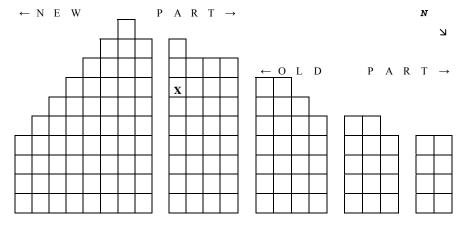
Rodney J. Caron
Born Nov. 5, 1957
Died June 5, 1986

Additional Information
Forever in our hearts
Rodney Caron, 6/5/86, cremation (grave #4)

Source(s)

A

Above name on marker Sunapee cemetery records, South cemetery chart



South Cemetery Harding Hill Rd. Sunapee

Approx. Grave Location Signified by "X"

CHAPMAN, Cleora M.



Owner of Record:	Morrill F. Chapman
Lot Number:	31 10x15
Grave Marker(s):	Memorial
Other Marker(s):	

FRONT BACK

Morrill F. Chapman
1889 – 1972
His wife
Cleora M. Plummer
1911 - 1992

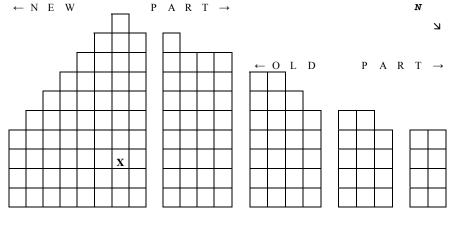
Additional Information

Source(s)

Newton E. Chapman, Mar. 18 1946, age 89, pine box, grave #1 Cleora Chapman, 5/1/92, grave #3

M. F. Chapman, Aug. 30, 1972, age 82, cement vault, grave #4

Sunapee cemetery records, South cemetery chart



South Cemetery Harding Hill Rd. Sunapee

Approx. Grave Location Signified by "X"

CHAPMAN, Merton



Owner of Record: Chapman / Signorino

Lot Number: 45 – grave #1

Grave Marker(s): [unmarked]

Other Marker(s):

Alison Signorino – grave 1, flat
George L Hoy - memorial

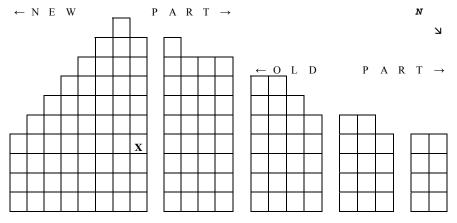
FRONT BACK

Additional Information

Merton D. Chapman, March 18, 1946, age 58, pine box, grave #1 Alison Signorino, July 15, 1982, grave #1 Lot 45 grave #1, issued Morrill F. Chapman, 9/29/1948 Lot 45 grave #1, issued to Christopher Signorino, 1982 [Alison Signorino was buried atop of Morrill F. Chapman]

Source(s)

Sunapee cemetery records, card-file entry Sunapee cemetery records, South cemetery chart Sunapee cemetery records, deed #39 Sunapee cemetery records, deed #234 [Jeff Trow, cemetery commissioner]



Harding Hill Road →

South Cemetery Harding Hill Rd. Sunapee

CHAPMAN, Morrill F.



Owner of Record:	Morrill F. Chapman
Lot Number:	31 10x15
Grave Marker(s):	Memorial
Other Marker(s):	

FRONT BACK

Morrill F. Chapman 1889 – 1972 His wife Cleora M. Plummer 1911 - 1992

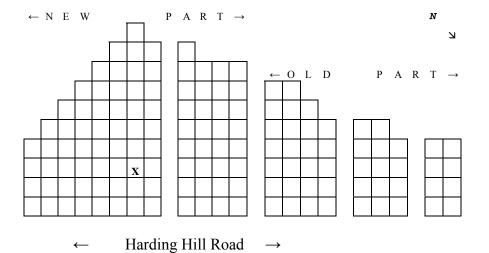
Additional Information

Source(s)

Newton E. Chapman, Mar. 18 1946, age 89, pine box, grave #1 Cleora Chapman, 5/1/92, grave #3

M. F. Chapman, Aug. 30, 1972, age 82, cement vault, grave #4

Sunapee cemetery records, South cemetery chart



South Cemetery Harding Hill Rd. Sunapee

CHAPMAN, Newton E.



Owner of Record:	Morrill F. Chapman
Lot Number:	31 10x15
Grave Marker(s):	Memorial
Other Marker(s):	

FRONT BACK

Morrill F. Chapman 1889 – 1972 His wife Cleora M. Plummer 1911 - 1992

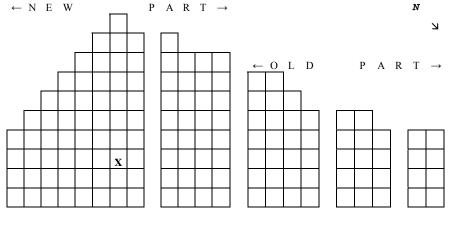
Additional Information

Source(s)

Newton E. Chapman, Mar. 18 1946, age 89, pine box, grave #1 Cleora Chapman, 5/1/92, grave #3

M. F. Chapman, Aug. 30, 1972, age 82, cement vault, grave #4

Sunapee cemetery records, South cemetery chart



South Cemetery Harding Hill Rd. Sunapee

Approx. Grave Location Signified by "X"

CHARON, Louis P.



Owner of Record:

Lot Number:

Grave Marker(s):

Other Marker(s):

Richard & Joan Hastings

63 graves 1&2

Military

Am. Legion flag holder

FRONT BACK

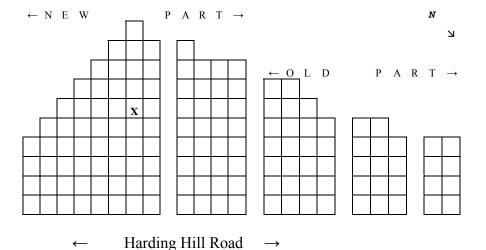
Louis Peter Charon
US Army
World War II
April 28, 1926 – Jun. 20, 2002

Additional Information

Source(s)

Lot 63, price \$100, issued to Richard & Joan Hastings, graves 1&2 Lot 63, Louis Charon, 6/20/02, cremated grave 2

Sunapee cemetery records, Deed book 3, cert 264 Sunapee cemetery records, South cemetery chart



South Cemetery Harding Hill Rd. Sunapee

CLAPP, Benjamin



Owner of Record:

Lot Number:

Grave Marker(s):

Other Marker(s):

Foot markers: (6) P Clapp;

B. Clapp; [broken, unreadable];

Sara Jane [daughter]; S Wells;

"my Husband"

FRONT BACK

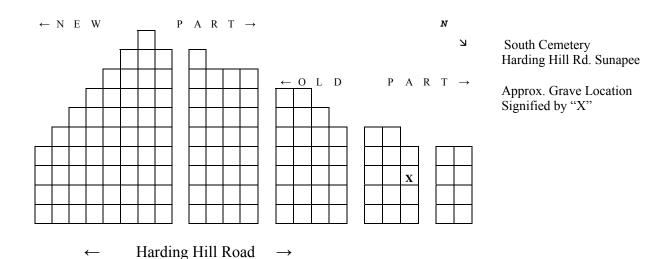
[north side] [south side]
Samuel Wells, Esq. Benjamin Clapp
Died June 27,1863 Died March 7, 1866
Age 46 Age 83

Additional Information

Source(s)

Sally Clapp, wife of Samuel Wells, died Sept. 8, 1890, age 71 Polly, wife of Benjamin Clapp, died March 11, 1871, age 79 yrs. 3 mos.

Written on west side of monument Written on east side of monument

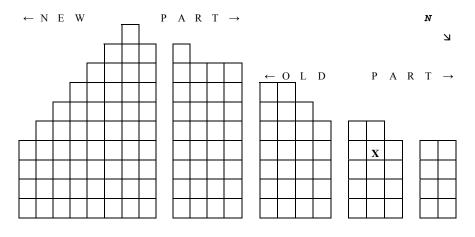


		, all	10.33	
		W.		
教施品企				* 3
100	Armin	1178		
	101		STATE OF	
			350	
e w V				1
			100 miles	
5 11		2.370		
No. of the last				193
	124	-	100	

Owner of Record:	Unknown	
Lot Number:	Unknown	
Grave Marker(s):	Headstone	
Other Marker(s):		
	·	

FRONT	BACK
John Clapp Died April 1, 1867 Age 81 years 1 month	

Additional Information Source(s)



South Cemetery Harding Hill Rd. Sunapee

Approx. Grave Location Signified by "X"

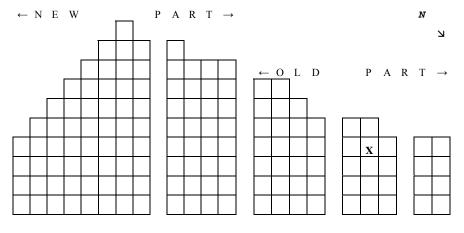
a ville. V	N A	
	SPORTE	
	JOHN GLAPP. DIED	1
	E. SI vrs. 6 mos.	
	10 mm - 10 mm	
and women to	Vin Carlon San San	1

Owner of Record:	Unknown
Lot Number:	Unknown
Grave Marker(s):	Headstone
Other Marker(s):	

FRONT BACK

Polly
Wife of
John Clapp
Died
Jan. 19, 1871
Age 81 years 6 month

Additional Information Source(s)



South Cemetery Harding Hill Rd. Sunapee

Approx. Grave Location Signified by "X"



Owner of Record: Unknown

Lot Number: Unknown

Grave Marker(s): Monument

Other Marker(s): Foot markers: (6) P Clapp;

B. Clapp; [broken, unreadable];
Sara Jane [daughter]; S Wells;
"my Husband"

FRONT
[north side]
Samuel Wells, Esq.
Died June 27,1863
Age 46

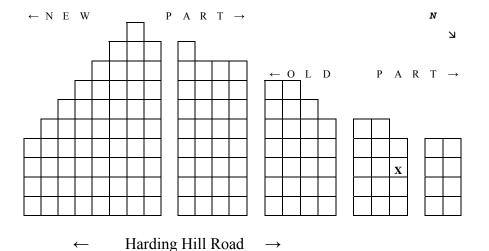
BACK
[south side]
Benjamin Clapp
Died March 7, 1866
Age 83

Additional Information

Source(s)

Sally Clapp, wife of Samuel Wells, died Sept. 8, 1890, age 71 Polly, wife of Benjamin Clapp, died March 11, 1871, age 79 yrs. 3 mos.

Written on west side of monument Written on east side of monument



South Cemetery Harding Hill Rd. Sunapee



Owner of Record: Unknown

Lot Number: Unknown

Grave Marker(s): Monument

Other Marker(s): Foot markers: (6) P Clapp;

B. Clapp; [broken, unreadable];

Sara Jane [daughter]; S Wells; "my Husband"

FRONT
[north side]
Samuel Wells, Esq.
Died June 27,1863
Age 46

BACK
[south side]
Benjamin Clapp
Died March 7, 1866
Age 83

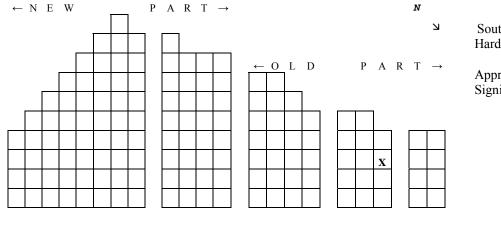
Additional Information

Harding Hill Road

Source(s)

Sally Clapp, wife of Samuel Wells, died Sept. 8, 1890, age 71 Polly, wife of Benjamin Clapp, died March 11, 1871, age 79 yrs. 3 mos.

Written on west side of monument Written on east side of monument



South Cemetery Harding Hill Rd. Sunapee

COLBURN, Charles



Owner of Record: Unknown

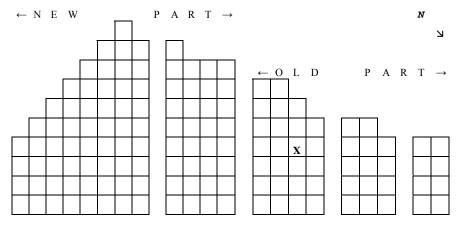
Lot Number: Unknown

Grave Marker(s): Memorial (dual)

Other Marker(s): VFW flag holder

Capt.
Charles Colburn Phoebe Hurd
Died his wife
Dec. 30, 1865 Died Nov. 19, 1896
Age 71 years 1 month Age 94 years 7 months 26 days

Additional Information Source(s)



South Cemetery Harding Hill Rd. Sunapee

Approx. Grave Location Signified by "X"

COLBURN, Hephzibah J.



Owner of Record: Unknown

Lot Number: Unknown

Grave Marker(s): Monument

Other Marker(s): Foot markers: Mehitable; Lyman;

Hephzibah

FRONT BACK

[south side] Lyman Colburn Died June 23, 1896 Age 71 years 1 month 16 days [north side]
Mehitable A. Sanborn
Wife of
Lyman Colburn
Formerly wife of
Chester Barrett
Died Sept. 12, 1896
Age 60 years 3 months 4 days

Additional Information

Source(s)

"COLBURN"; Odd Fellows Symbol Hephzibah J. Gillingham, wife of Lyman Colburn, died Oct. 14, 1881, age East side of marker West side of marker

49 years 9 months

 $\leftarrow \text{N E W} \qquad \text{P A R T} \rightarrow \qquad \text{N}$

South Cemetery Harding Hill Rd. Sunapee

Approx. Grave Location Signified by "X"

← O L D P A R T →

COLBURN, Lyman



Owner of Record: Unknown
Lot Number: Unknown
Grave Marker(s): Monument

Other Marker(s): Foot markers: Mehitable; Lyman;

Hephzibah

FRONT BACK

[south side] Lyman Colburn Died June 23, 1896 Age 71 years 1 month 16 days [north side]
Mehitable A. Sanborn
Wife of
Lyman Colburn
Formerly wife of
Chester Barrett
Died Sept. 12, 1896
Age 60 years 3 months 4 days

Additional Information

Source(s)

"COLBURN"; Odd Fellows Symbol Hephzibah J. Gillingham, wife of Lyman Colburn, died Oct. 14, 1881, age East side of marker West side of marker

49 years 9 months

South Cemetery Harding Hill Rd. Sunapee

Approx. Grave Location Signified by "X"

COLBURN, Mehitable A.



Owner of Record: Unknown

Lot Number: Unknown

Grave Marker(s): Monument

Other Marker(s): Foot markers: Mohitable: Lymon:

Other Marker(s): Foot markers: Mehitable; Lyman; Hephzibah

FRONT BACK

[south side] Lyman Colburn Died June 23, 1896 Age 71 years 1 month 16 days [north side]
Mehitable A. Sanborn
Wife of
Lyman Colburn
Formerly wife of
Chester Barrett
Died Sept. 12, 1896
Age 60 years 3 months 4 days

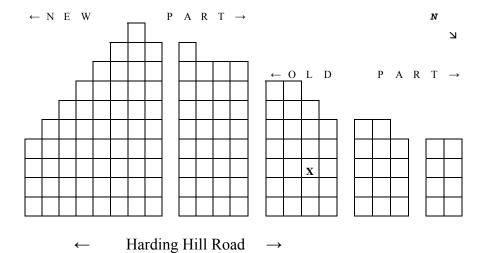
Source(s)

Additional Information

"COLBURN"; Odd Fellows Symbol Hephzibah J. Gillingham, wife of Lyman Colburn, died Oct. 14, 1881, age

49 years 9 months

East side of marker West side of marker



South Cemetery Harding Hill Rd. Sunapee

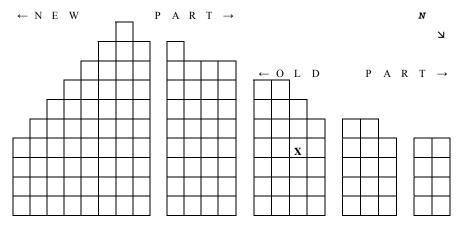
COLBURN, Phoebe



Owner of Record:	Unknown
Lot Number:	Unknown
Grave Marker(s):	Memorial (dual)
Other Marker(s):	VFW flag holder
•	

Capt.
Charles Colburn Phoebe Hurd
Died his wife
Dec. 30, 1865 Died Nov. 19, 1896
Age 71 years 1 month Age 94 years 7 months 26 days

Additional Information Source(s)



South Cemetery Harding Hill Rd. Sunapee

Approx. Grave Location Signified by "X"



Owner of Record:	Unknown
Lot Number:	Unknown
Grave Marker(s):	Headstone (partial)
Other Marker(s):	
	•

FRONT	BACK
ALICE	

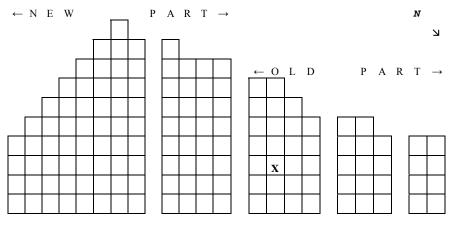
Source(s)

Additional Information
Alice, wife of Joseph C. Colby, died Nov. 28, [no year] 21 yrs., 3 mos. 14

Ethel Norris, "Sunapee Cemetery Inscriptions" Sunapee Library copy, page 13.

Note: original marker location shown with "X" below – current marker on

top of stone wall at rear of cemetery



South Cemetery Harding Hill Rd. Sunapee

Approx. Grave Location Signified by "X"

Harding Hill Road



Owner of Record: Beatrice M. Colby Lot Number: 10x16 Grave Marker(s): Memorial Flat marker (2) Other Marker(s):

FRONT	BACK
COLBY	Melinda F.
	Wife of
	Franklin J.
	1860 - 1943
	Edgar C.
	1886 - 1902
	Belver K.
	1889 – 1959
	Beatrice M.
	1895 - 1972

Additional Information Source(s)

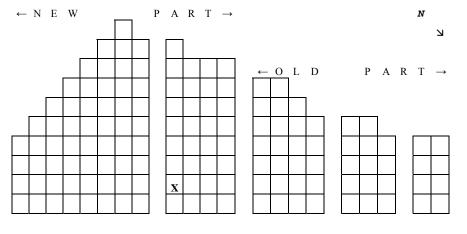
Beatrice Belver Lot 23, price \$15. issued to Beatrice M. Colby, 11 Dec. 1943

Lot 23, Belver K. Colby, July 29, 1959, age 70, pine box, grave 2

Beatrice M. Colby, June 7, 1972, age 76, grave 3

Flat marker

Sunapee cemetery records, Deed book 1, cert 34 Sunapee cemetery records, South cemetery chart



Harding Hill Road

South Cemetery Harding Hill Rd. Sunapee



Owner of Record: Beatrice M. Colby Lot Number: 10x16 Grave Marker(s): Memorial Flat marker (2) Other Marker(s):

FRONT	BACK
COLBY	Melinda F.
	Wife of
	Franklin J.
	1860 - 1943
	Edgar C.
	1886 - 1902
	Belver K.
	1889 – 1959
	Beatrice M.
	1895 - 1972

Additional Information Source(s)

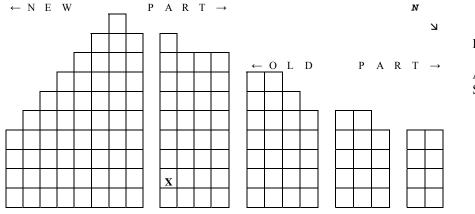
Flat marker

Beatrice Belver Lot 23, price \$15. issued to Beatrice M. Colby, 11 Dec. 1943

Lot 23, Belver K. Colby, July 29, 1959, age 70, pine box, grave 2

Beatrice M. Colby, June 7, 1972, age 76, grave 3

Sunapee cemetery records, Deed book 1, cert 34 Sunapee cemetery records, South cemetery chart



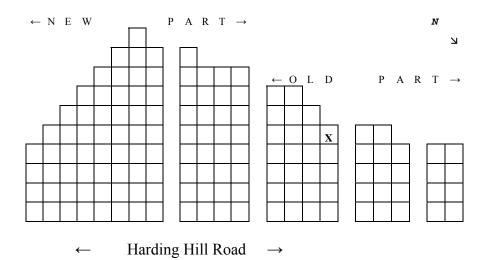
Harding Hill Road

South Cemetery Harding Hill Rd. Sunapee

	() 图 () ()	
	CLARENCE COLBY	
	97 4030	
为 家文主义。人们会	版的自然的學習是是是是是	

Owner of Record:	Unknown
Lot Number:	unknown
Grave Marker(s):	Flat
Other Marker(s):	

FRONT	BACK
CLARENCE COLBY 1897 - 1930	
Additional Information	Source(s)



South Cemetery Harding Hill Rd. Sunapee

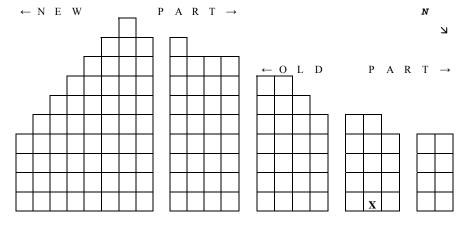


Owner of Record:	Unknown
Lot Number:	Unknown
Grave Marker(s):	Headstone
Other Marker(s):	
·	
•	

FRONT	BACK
Edgar C. May 14 `1885 Feb. 5, 1902 Son of F J & M F	BACK
Colby	

Additional Information Source(s)

"Loving friends weep not for me" Verse beneath names on marker



← Harding Hill Road →

South Cemetery Harding Hill Rd. Sunapee



Owner of Record:

Lot Number:

Grave Marker(s):

Other Marker(s):

Beatrice M. Colby

23, 10x16

Memorial

Flat marker (2)

FRONT	BACK
FRONT COLBY	Melinda F. Wife of Franklin J. 1860 – 1943 Edgar C. 1886 – 1902 Belver K. 1889 – 1959
	Beatrice M. 1895 – 1972

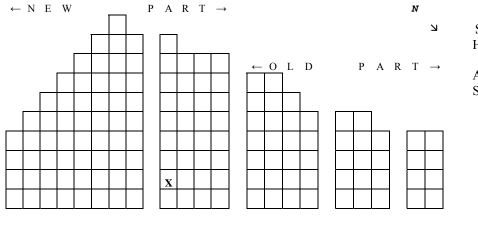
Additional Information Source(s)

Flat marker

Belver Lot 23, price \$15. issued to Beatrice M. Colby, 11 Dec. 1943 Lot 23, Belver K. Colby, July 29, 1959, age 70, pine box, grave 2 Beatrice M. Colby, June 7, 1972, age 76, grave 3

Beatrice

Sunapee cemetery records, Deed book 1, cert 34 Sunapee cemetery records, South cemetery chart



← Harding Hill Road →

South Cemetery Harding Hill Rd. Sunapee

		3
Name of Street		
		1483
	A SPAULING	
	Galleria	

Owner of Record:	Unknown	
Lot Number:	Unknown	
Grave Marker(s):	Memorial	
Other Marker(s):	None	

FRONT BACK

George W. Colby

1836 – 1920

His wife

Elvira L. Colby

1838 - 1878

His wife

Jennie Spaulding

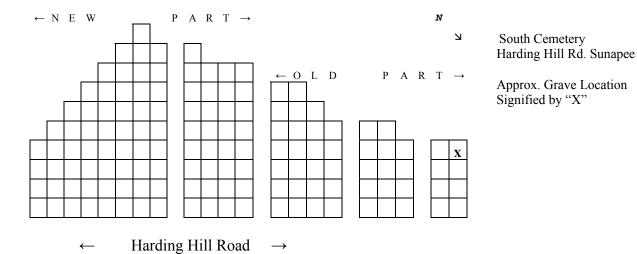
1853 – 1927

Emma A. Spaulding

1861 - 1898

Additional Information Source(s)

COLBY written at base



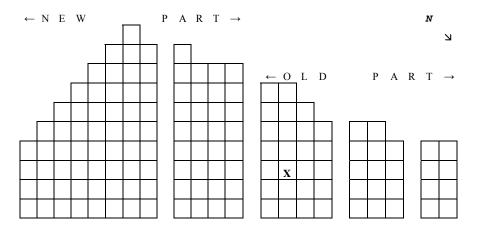
COLBY, Eugenia M.



Owner of Record:	Unknown	
Lot Number:	Unknown	
Grave Marker(s):	Headstone	
Other Marker(s):		

Eugenia M.
Wife of
Joseph C. Colby
Died
Aug. 21, 1887
Age 33 yrs 3 mos.

Additional Information Source(s)



Approx. Grave Location Signified by "X"

Harding Hill Rd. Sunapee

South Cemetery



Owner of Record:	Charles S. Young
Lot Number:	26, 10x24
Grave Marker(s):	Memorial
Other Marker(s):	

FRONT BACK

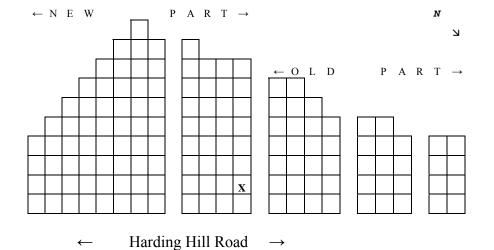
Charles S. Young Apr. 9, 1854 – Apr. 25, 1939 Flora L. Colby His wife Oct. 7, 1861 – Mar. 16, 1924

Additional Information

Source(s)

"YOUNG"
Lot 26, price \$15, issued to Charles S. Young 19 June 1924
Lot 26, Charles S. Young

At base of marker Sunapee cemetery records, Deed book 1, cert 15 Sunapee cemetery records, South cemetery chart



South Cemetery Harding Hill Rd. Sunapee

COLBY, Franklin J.



Owner of Record:	Unknown
Lot Number:	Unknown
Grave Marker(s):	Headstone
Other Marker(s):	

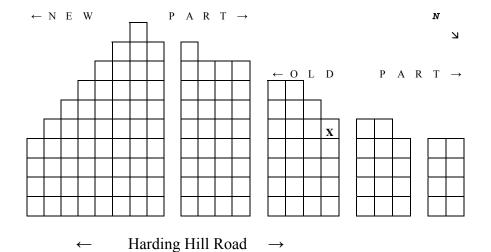
FRONT BACK

Franklin J. Colby
May 14, 1839
Feb 18, 1900

Additional Information
We miss thee from our home dear,
We miss thee from thy place

Source(s)

Beneath dates on marker



South Cemetery Harding Hill Rd. Sunapee



Owner of Record:	Unknown
Lot Number:	Unknown
Grave Marker(s):	Memorial
Other Marker(s):	None

George W. Colby

1836 – 1920

His wife

Elvira L. Colby

1838 - 1878

His wife

Jennie Spaulding

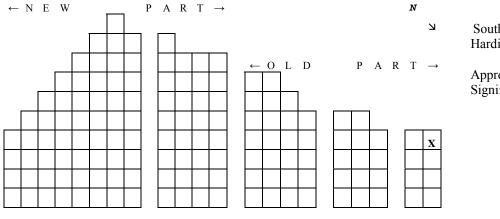
1853 – 1927

Emma A. Spaulding

1861 - 1898

Additional Information Source(s)

COLBY written at base



← Harding Hill Road →

South Cemetery Harding Hill Rd. Sunapee

COLBY, Herbert V.

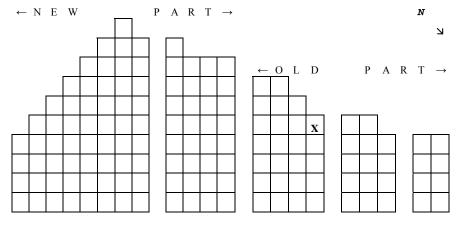


Owner of Record:	Unknown
Lot Number:	Unknown
Grave Marker(s):	Headstone
Other Marker(s):	

FRONT BACK

Herbert V. Colby
Mar. 22, 1873
July 31, 1928

Additional Information Source(s)



South Cemetery Harding Hill Rd. Sunapee

Approx. Grave Location Signified by "X"

		3
Care and		
) are
	SENSE SMULDING	
	GELENO	

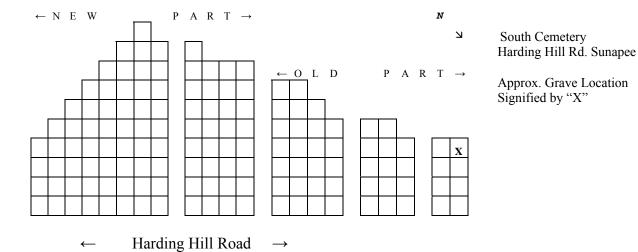
Owner of Record:	Unknown
Lot Number:	Unknown
Grave Marker(s):	Memorial
Other Marker(s):	None

FRONT BACK

George W. Colby
1836 – 1920
His wife
Elvira L. Colby
1838 - 1878
His wife
Jennie Spaulding
1853 – 1927
Emma A. Spaulding
1861 - 1898

Additional Information Source(s)

COLBY written at base





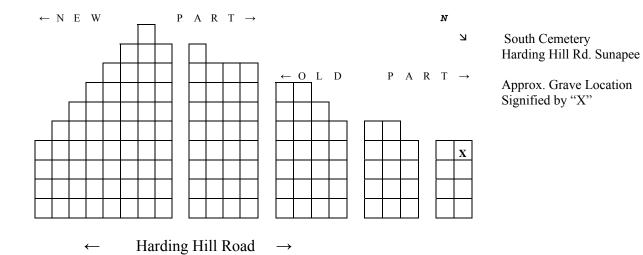
Owner of Record:	Unknown
Lot Number:	Unknown
Grave Marker(s):	Headstone
Other Marker(s):	None

FRONT BACK

John Colby
Died
June 13, 1858
Age 46 years 7 days

Additional Information Source(s)

"Dearest father thou hast left us We thy loss most deeply feel But 'tis God that has bereft us He can all our sorrows heal" Written beneath age on stone



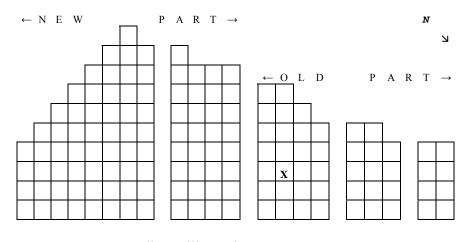
160	2000	
Inch.		
	STRII C. CO.	
	El mit	
	Feb. 8.1910.	
	A. G.	1000
	027000	
A VEL	Malaca As	

Owner of Record:	Unknown
Lot Number:	Unknown
Grave Marker(s):	Headstone
Other Marker(s):	
•	

FRONT BACK

Joseph C. Colby
Died
Feb. 8, 1910
Age 66 years 6 months
& 21 days

Additional Information Source(s)



South Cemetery Harding Hill Rd. Sunapee

Approx. Grave Location Signified by "X"

COLBY, Katharine

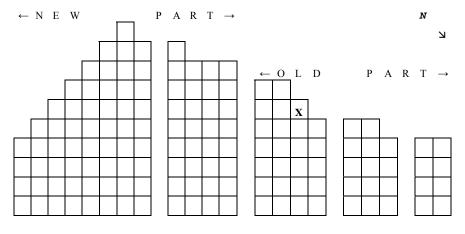


Owner of Record:	Unknown
Lot Number:	Unknown
Grave Marker(s):	Headstone (dual)
Other Marker(s):	

FRONT BACK

Levi Colby Katharine
Died Wife of
May 28, 1891 Levi Colby
Age 89 Died
Jan. 3 1871
Age 69 yrs. 3 mos.

Additional Information Source(s)



South Cemetery Harding Hill Rd. Sunapee

Approx. Grave Location Signified by "X"

4	
	SA MOTHES.
123	多學學 為
	of the College
* * *	100
V4.33	
< 100	

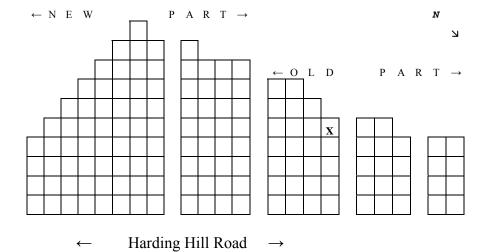
Owner of Record:	Unknown
Lot Number:	Unknown
Grave Marker(s):	Headstone
Other Marker(s):	

FRONT	BACK
Our Mother	
Laura J. Sanborn	
Wife of	
Franklin J. Colby	
Died	
April 17, 1883	
Age 59 yrs, 2 months, 11 days	

Additional Information Source(s) "Where this lonely marble weeps

A friend, a wife, and mother sleeps."

Verse beneath age on marker



South Cemetery Harding Hill Rd. Sunapee

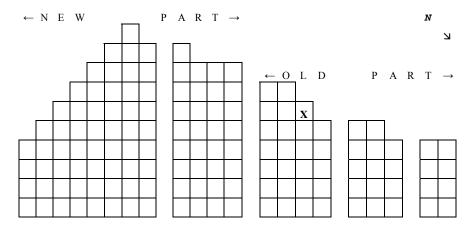


Owner of Record:	Unknown
Lot Number:	Unknown
Grave Marker(s):	Headstone (dual)
Other Marker(s):	

FRONT BACK

Levi Colby Katharine
Died Wife of
May 28, 1891 Levi Colby
Age 89 Died
Jan. 3 1871
Age 69 yrs. 3 mos.

Additional Information Source(s)



← Harding Hill Road →

South Cemetery Harding Hill Rd. Sunapee



Owner of Record: Beatrice M. Colby Lot Number: 10x16 Grave Marker(s): Memorial Flat marker (2) Other Marker(s):

FRONT	BACK
FRONT COLBY	Melinda F. Wife of Franklin J. 1860 – 1943 Edgar C. 1886 – 1902 Belver K. 1889 – 1959
	Beatrice M. 1895 – 1972

Additional Information Source(s)

Beatrice Belver Lot 23, price \$15. issued to Beatrice M. Colby, 11 Dec. 1943

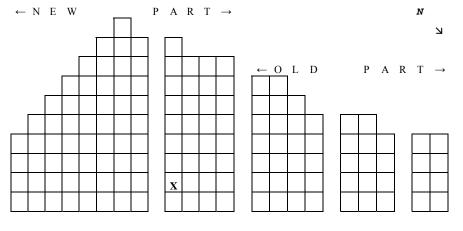
Lot 23, Belver K. Colby, July 29, 1959, age 70, pine box, grave 2

Beatrice M. Colby, June 7, 1972, age 76, grave 3

Sunapee cemetery records, Deed book 1, cert 34

Flat marker

Sunapee cemetery records, South cemetery chart



Harding Hill Road

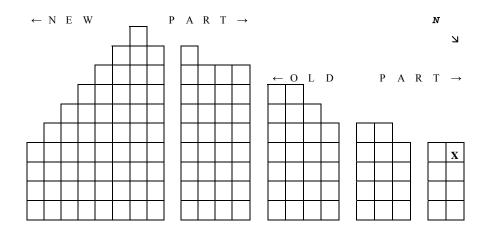
South Cemetery Harding Hill Rd. Sunapee



Owner of Record:	Unknown	
Lot Number:	Unknown	
Grave Marker(s):	Headstone	
Other Marker(s):	None	

S. Frankie
Daut. Of
John & Sarah L.
Colby
Died Nov. 19, 1875
Age 27 years 6 months

Additional Information Source(s)
"Think parents while sweet tears are shed Written beneath age on stone
How blessed are the early dead"



Harding Hill Road

South Cemetery Harding Hill Rd. Sunapee

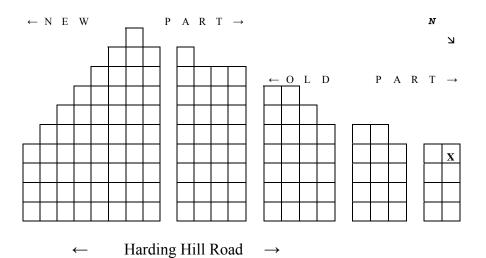
2 X X			ı
MITTERS .			
76		38	
Miles and San	10152 0053	. 2	
1000	neget -	43.	ı
2,25,34,765	DIAY S. USA		
100	E. 60 VUS.	1 4 1	
	/ /	-	ļ
	A Think the	error and	
A			
A STATE OF			
		1	
	and a	14.50	

Additional Information

Owner of Record:	Unknown
Lot Number:	Unknown
Grave Marker(s):	Headstone
Other Marker(s):	None

FRONT	BACK
Sarah L. Wife of John Colby Died	DACK
May 2, 1883 Age 69 years	

Sleep thou dear mother, sleep Death shall not hold thee long And in the morning thou shall rise To join the blood washed throng Source(s)
Written beneath age on stone



South Cemetery Harding Hill Rd. Sunapee

COUSINS, Marian H.



Owner of Record:	Leon Rollins
Lot Number:	66 10x16
Grave Marker(s):	Memorial
Other Marker(s):	

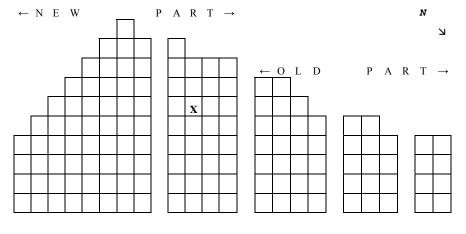
FRONT BACK

DeMayo Marian H. Cousins
1915 - 1969

Additional Information

Source(s)

Lot 60, price \$25, issued to Leon Rollins January 18, 1964 Lot 60, M. H. DeMayo, June 14, 1969, age 53, cement vault, grave 1 Sunapee cemetery records, Deed book 2, cert 100 Sunapee cemetery records, South cemetery chart



South Cemetery Harding Hill Rd. Sunapee

Approx. Grave Location Signified by "X"

← Harding Hill Road

CROWELL, Celia A.



Owner of Record:
Lot Number:
Grave Marker(s):

Other Marker(s):

Foot markers: husband; wife
Horace Crowell (see below)

FRONT BACK

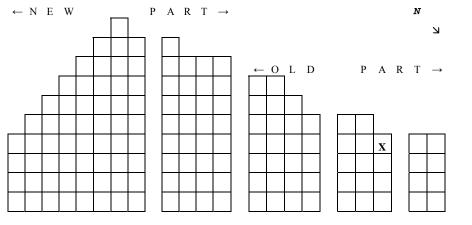
[west side]
Hazen Crowell
Died
Nov. 22, 1885
Age 81 yrs, 1 month
& 23 days
Celia Angell
His wife
Died
May 6, 1895
Age 83 yrs, 8 months
& 26 days

Additional Information

Harding Hill Road

Source(s)

H. Crowell H. A. Crowell Horace A. Crowell, 1833 - 1913 At base of North side of monument At base of South side of monument Separate small marker within grave area



South Cemetery Harding Hill Rd. Sunapee

CROWELL, Hazen



Owner of Record: Unknown

Lot Number: Unknown

Grave Marker(s): Monument

Other Marker(s): Foot markers: husband; wife

Horace Crowell (see below)

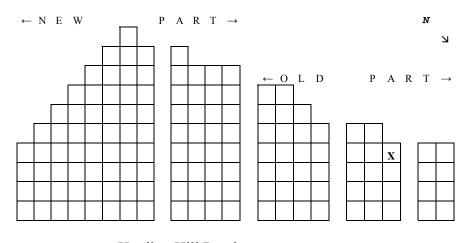
FRONT BACK

[west side]
Hazen Crowell
Died
Nov. 22, 1885
Age 81 yrs, 1 month
& 23 days
Celia Angell
His wife
Died
May 6, 1895
Age 83 yrs, 8 months
& 26 days

Additional Information

Source(s)

H. Crowell H. A. Crowell Horace A. Crowell, 1833 - 1913 At base of North side of monument At base of South side of monument Separate small marker within grave area



South Cemetery Harding Hill Rd. Sunapee

Approx. Grave Location Signified by "X"

← Harding Hill Road

CROWELL, Horace A.



Owner of Record: Unknown

Lot Number: Unknown

Grave Marker(s): Monument

Other Marker(s): Foot markers: husband; wife

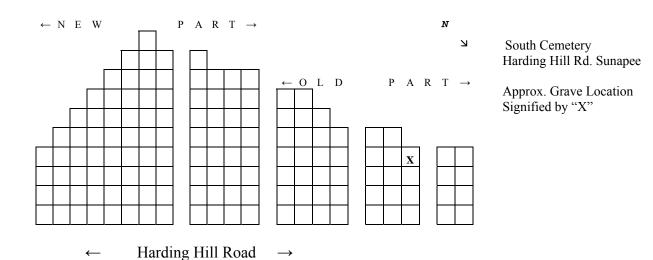
Horace Crowell (see below)

FRONT BACK

[west side]
Hazen Crowell
Died
Nov. 22, 1885
Age 81 yrs, 1 month
& 23 days
Celia Angell
His wife
Died
May 6, 1895
Age 83 yrs, 8 months
& 26 days

Additional Information Source(s)

H. Crowell H. A. Crowell Horace A. Crowell, 1833 - 1913 At base of North side of monument At base of South side of monument Separate small marker within grave area



CROWELL, Mary



Owner of Record: Unknown

Lot Number: Unknown

Grave Marker(s): Monument

Other Marker(s): Foot markers: M Lear; J Lear;

P Crowell; R Crowell; A L Lear;

M V Lear; D J Lear

FRONT BACK

[west side]
Maj.
Joseph Lear
Died
Aug 19, 1867
Age 67 yrs, 9 months, 19 days
Mary Crowell
His wife died
April 28 1875
Age 75 yrs, 11 months, 26 days

[east side]
Martin V. Lear
Died
Jan. 14, 1890
Age 51 years 3 months
Annah L. Lear
Died
Jan 1, 1893
Age 50 yrs 4 months

Additional Information

Source(s)

Deane J. Lear, died Jan. 4, 1890, age 23 yrs, 6 months

Peter Crowell, died Feb. 7, 1875, age 78; Rachel Angell, his wife, died

Nov. 26, 1887, age 77

CROWELL

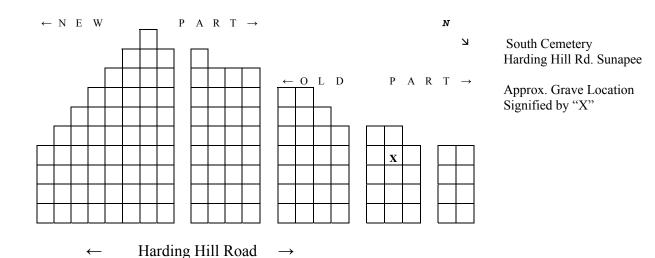
Mary, daughter of Joseph & Mary Lear, died Dec. 10, 1849, age 22

North side of monument

At base of North side of monument

South side of monument

At base of South side of monument Separate small marker within grave area



CROWELL, Peter



Owner of Record: Unknown

Lot Number: Unknown

Grave Marker(s): Monument

Other Marker(s): Foot markers: M Lear; J Lear;
P Crowell; R Crowell; A L Lear;

M V Lear; D J Lear

FRONT BACK

[west side]
Maj.
Joseph Lear
Died
Aug 19, 1867
Age 67 yrs, 9 months, 19 days
Mary Crowell
His wife died
April 28 1875
Age 75 yrs, 11 months, 26 days

[east side]
Martin V. Lear
Died
Jan. 14, 1890
Age 51 years 3 months
Annah L. Lear
Died
Jan 1, 1893
Age 50 yrs 4 months

Additional Information

Source(s)

Deane J. Lear, died Jan. 4, 1890, age 23 yrs, 6 months

LEAR

Peter Crowell, died Feb. 7, 1875, age 78; Rachel Angell, his wife, died

North side of monument

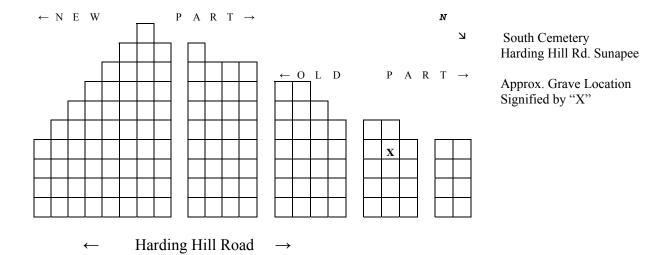
At base of North side of monument

South side of monument

Nov. 26, 1887, age 77

CROWELL At base of South side of monument
Mary, daughter of Joseph & Mary Lear, died Dec. 10, 1849, age 22

At base of South side of monument
Separate small marker within grave area



CROWELL, Rachel



Owner of Record: Unknown Lot Number: Unknown Grave Marker(s): Monument

Foot markers: M Lear; J Lear; Other Marker(s):

P Crowell; R Crowell; A L Lear;

M V Lear; D J Lear

FRONT BACK

[west side] Maj. Joseph Lear Died Aug 19, 1867 Age 67 yrs, 9 months, 19 days Mary Crowell His wife died April 28 1875 Age 75 yrs, 11 months, 26 days

[east side] Martin V. Lear Died Jan. 14, 1890 Age 51 years 3 months Annah L. Lear Died Jan 1, 1893 Age 50 yrs 4 months

Additional Information

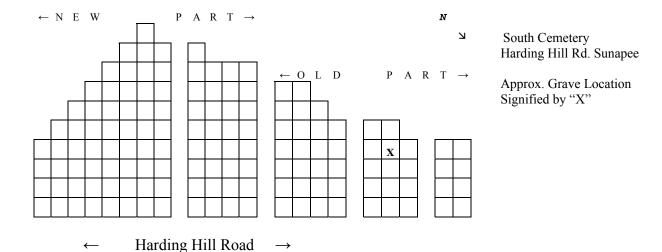
Source(s)

Deane J. Lear, died Jan. 4, 1890, age 23 yrs, 6 months North side of monument At base of North side of monument Peter Crowell, died Feb. 7, 1875, age 78; Rachel Angell, his wife, died South side of monument

Nov. 26, 1887, age 77

At base of South side of monument

Mary, daughter of Joseph & Mary Lear, died Dec. 10, 1849, age 22 Separate small marker within grave area



CUNNISON, Lemira A.



Owner of Record: Unknown

Lot Number: Unknown

Grave Marker(s): Monument

Other Marker(s): Foot markers: L.A. Trask; Sally;

M.A. Angell; W.A. Angell

FRONT BACK
ANGELL

Murvin A. Angell
Died Nov. 29, 1864
Age 38
"Lo where this silent marble weeps
A friend, a husband, a father sleeps"

Additional Information

Harding Hill Road

Source(s)

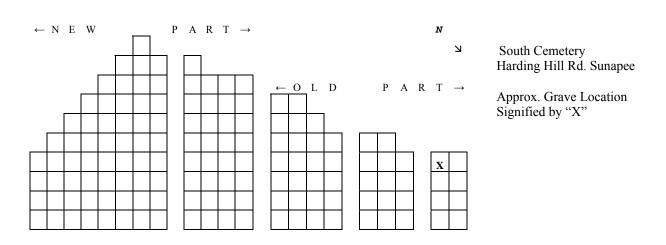
Lemira A. Cunnison, wife of A.K. Trask, formerly wife of M.A. Angell, died May 30, 1882, age 49

Welcome A. Angel, died Sept. 11, 1876, age 77 yrs, 11 mos. 23 days,

Sally, wife of W.A. Angell, died Nov. 30, 1871, in her 80th year

North side of monument

South side of monument



CURRIER, Daniel S.



Owner of Record:	Unknown
Lot Number:	Unknown
Grave Marker(s):	Headstone
Other Marker(s):	

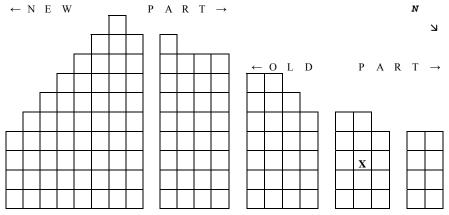
FRONT BACK

Daniel S. Currier
Died
Feb. 18, 1870
Age 70

Additional Information Source(s)

"husband and father"

Verse beneath age on marker



← Harding Hill Road →

South Cemetery Harding Hill Rd. Sunapee

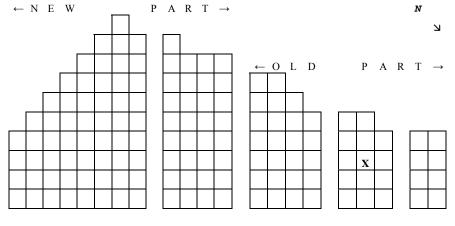
CURRIER, Joshua



Owner of Record:	Unknown	
Lot Number:	Unknown	
Grave Marker(s):	Headstone	
Other Marker(s):		

FRONT	BACK
In Memory of Joshua Currier Esquire Who died Aug. 12 th 1822	

Additional Information Source(s)



South Cemetery Harding Hill Rd. Sunapee

Approx. Grave Location Signified by "X"

← Harding Hill Road

CURRIER, Polly



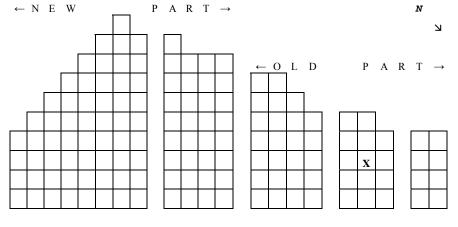
Owner of Record: Lot Number: Grave Marker(s):	Unknown Unknown Headstone
Other Marker(s):	

FRONT	BACK
Polly Wife of Daniel S. Currier Died July 29, 1871 Age 68	

Additional Information Source(s)

"beloved mother"

Verse beneath age on marker



South Cemetery Harding Hill Rd. Sunapee

Approx. Grave Location Signified by "X"

← Harding Hill Road →

CURTICE, Judith

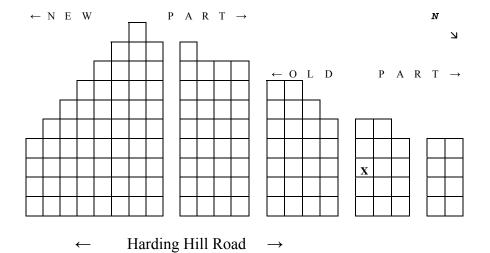


Owner of Record:	Unknown	
Lot Number:	Unknown	
Grave Marker(s):	Headstone	
Other Marker(s):		

FRONT BACK

Judith Curtice
Died
April 9, 1867

Additional Information Source(s)



South Cemetery Harding Hill Rd. Sunapee

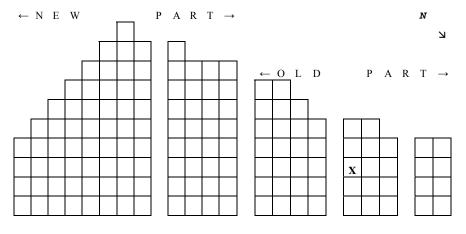
distance of			
104 Dec	CALEB W	HITAKER	
	1784	- 1860 ·	
	SARAH	CURTIS	
	1783 -	wife - 1870.	
	100000		
	Saddle N	aba's	
100		Mary Wall	
10 Sept 10 Sep			

Owner of Record:	Unknown
Lot Number:	Unknown
Grave Marker(s):	Headstone
Other Marker(s):	

FRONT BACK

Caleb Whitaker
1784 – 1860
Sarah Curtis
His wife
1783 - 1870

Additional Information Source(s)



South Cemetery Harding Hill Rd. Sunapee

Approx. Grave Location Signified by "X"

← Harding Hill Road −

DEMAYO, Marian H.



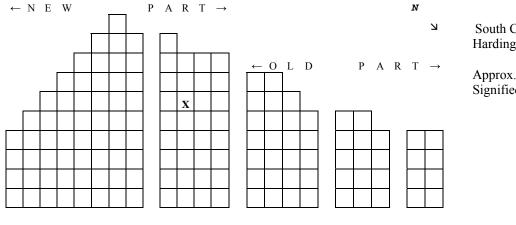
Owner of Record:	Leon Rollins
Lot Number:	66 10x16
Grave Marker(s):	Memorial
Other Meder (a)	
Other Marker(s):	
•	

FRONT	BACK
DeMayo	Marian H. Cousins 1915 - 1969

Additional Information

Source(s)

Lot 60, price \$25, issued to Leon Rollins January 18, 1964 Lot 60, M. H. DeMayo, June 14, 1969, age 53, cement vault, grave 1 Sunapee cemetery records, Deed book 2, cert 100 Sunapee cemetery records, South cemetery chart



← Harding Hill Road →

South Cemetery Harding Hill Rd. Sunapee

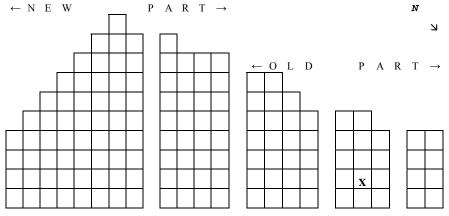
DICKENSON, Rachel C.

ervaeuri	Terror day	
	RACHERA	DIE
	dan of	翻
dh	Ashel d Sarah DICKEYSON.	
56	died Way \$1557	
372	E. 16 yrsd	Sec.
	Two.	-
1100	Link State of the	

Owner of Record:	Unknown
Lot Number:	Unknown
Grave Marker(s):	Headstone
Other Marker(s):	
``	

Rachel C.
Daughter of
Ashel & Sarah
Dickenson
Died May 8, 1857
Age 16 years &
1 months

Additional Information Source(s)



South Cemetery

Harding Hill Rd. Sunapee

Approx. Grave Location Signified by "X"

← Harding Hill Road

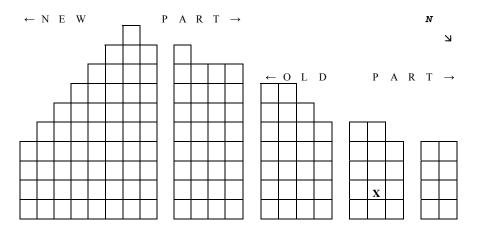
DICKENSON, Sarah E.



Owner of Record:	Unknown
Lot Number:	Unknown
Grave Marker(s):	Headstone
Other Marker(s):	
	_

Sarah E.
Daughter of
Ashel & Sarah
Dickenson
Died Sept. 10, 1856
Age 17 years &
2 months

Additional Information Source(s)



← Harding Hill Road →

South Cemetery Harding Hill Rd. Sunapee

DICKINSON, Ashel



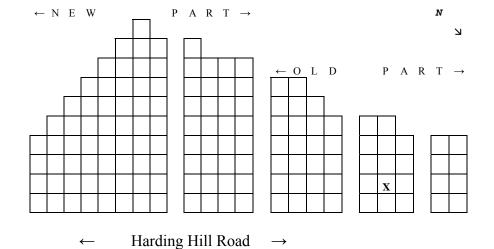
Owner of Record:	Unknown
Lot Number:	Unknown
Grave Marker(s):	Headstone
Other Marker(s):	

FRONT	BACK
Ashel Dickinson Died Jan. 6, 1874 Age 73 years 4 months	

Additional Information

Source(s)

"Our dear father has gone and left us We tried to keep him longer here But the hand of death we could not stay Twas firmly placed on that loved form And bore him from our midst away." Verse beneath age on marker



South Cemetery Harding Hill Rd. Sunapee

DICKINSON, Lucius A.



Owner of Record: Unknown
Lot Number: Unknown
Grave Marker(s): Memorial

Other Marker(s): Foot markers: (3) Martin, Mary,

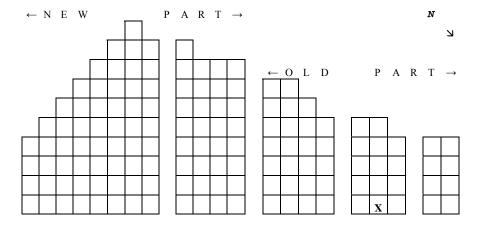
Lucius

FRONT BACK

Martin V. B. Dickinson 1838 – 1908 Mary S. F. Messer His wife 1842 – 1920 Lucius A. their son 1874 - 1877

Additional Information Source(s)

DICKINSON At base of marker



South Cemetery Harding Hill Rd. Sunapee

Approx. Grave Location Signified by "X"

← Harding Hill Road →

DICKINSON, Martin V. B.



Owner of Record: Unknown
Lot Number: Unknown
Grave Marker(s): Memorial

Other Marker(s): Foot markers: (3) Martin, Mary,

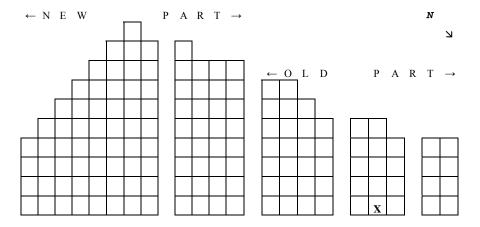
Lucius

FRONT BACK

Martin V. B. Dickinson 1838 – 1908 Mary S. F. Messer His wife 1842 – 1920 Lucius A. their son 1874 - 1877

Additional Information Source(s)

DICKINSON At base of marker



South Cemetery Harding Hill Rd. Sunapee

Approx. Grave Location Signified by "X"

← Harding Hill Road →

DICKINSON, Mary S. F.



Owner of Record: Unknown

Lot Number: Unknown

Grave Marker(s): Memorial

Other Marker(s): Foot markers: (3) Martin, Mary,

Lucius

FRONT BACK

Martin V. B. Dickinson 1838 – 1908 Mary S. F. Messer His wife 1842 – 1920 Lucius A. their son 1874 - 1877

Additional Information Source(s)

DICKINSON At base of marker

South Cemetery Harding Hill Rd. Sunapee

Approx. Grave Location Signified by "X"

← Harding Hill Road −

DICKINSON, Salley

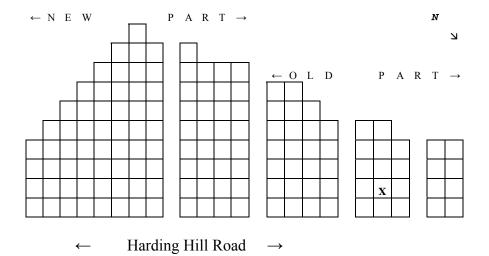


Owner of Record:	Unknown	
Lot Number:	Unknown	
Grave Marker(s):	Headstone	
Other Marker(s):		

Salley Angell
Wife of
Ashel Dickinson
Died
Nov. 21, 1894
Age 94 years

Additional Information
"Dear mother all thy pains are ended
All thy suffering now is o'er
And to joy thou hast ascended."

Source(s)
Verse beneath age on marker



South Cemetery Harding Hill Rd. Sunapee

DOLTON, Mary G.



Owner of Record:	Charles Rollins
Lot Number:	52 10x15
Grave Marker(s):	Flat
Other Marker(s):	Flat (2)

FRONT	BACK
Mary G. Dolton 1855 - 1937	

Source(s)

Additional Information

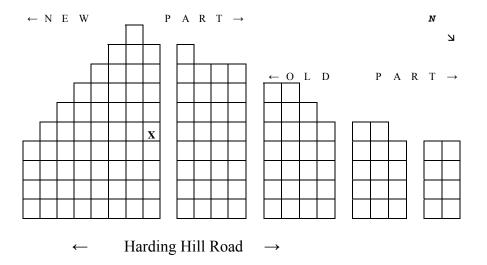
Lot 52, \$15, issued to Charles Rollins, 13 Aug. 1937

Lot 52, Charles Rollins, May 29, 1957, age 84, cement vault, grave #1

Addie M. Rollins, March 12, 1961, age 88, cement vault, grave #2

Lester Rollins, May 19, 1973, age 65, cement vault, grave #4

Sunapee cemetery records, Deed book 1, cert 21 Sunapee cemetery records, South cemetery chart



South Cemetery Harding Hill Rd. Sunapee

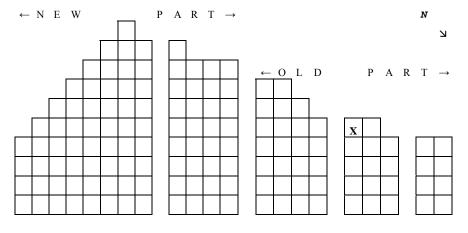
-			
	Jaco	te of Is Down	
		(6.1843) 28.	
		-	

Owner of Record:	Unknown
Lot Number:	Unknown
Grave Marker(s):	Headstone
Other Marker(s):	
·	

FRONT BACK

Irena
Wife of
Jacob Dow
Died
Oct. 16, 1843
Age 28

Additional Information Source(s)



South Cemetery Harding Hill Rd. Sunapee

Approx. Grave Location Signified by "X"

← Harding Hill Road −

DUDLEY, Mary A.



Owner of Record:

Lot Number:

Grave Marker(s):

Other Marker(s):

Foot markers: mother; father;

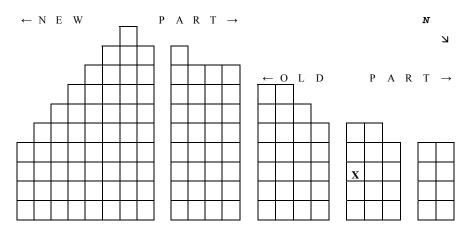
Myra; Louisa; Harvey

FRONT BACK

[west side]
Gilman Whitaker
1819 – 1893
His wife
Mary A. Dudley
1824 – 1896
Daughter
Myra J. Whitaker
1858 – 1883
Harvey H. Messer
1851 – 1937
His wife
Louisa C. Whitaker

WHITAKER MESSER

Additional Information Source(s)



South Cemetery Harding Hill Rd. Sunapee

Approx. Grave Location Signified by "X"

← Harding Hill Road

EASTMAN, Martha S.

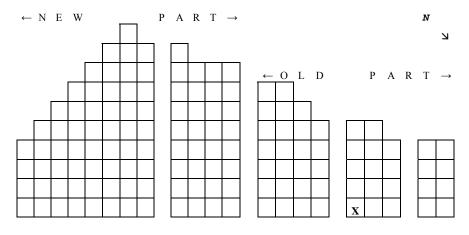


Owner of Record:	Unknown
Lot Number:	Unknown
Grave Marker(s):	Headstone
Other Marker(s):	
•	

FRONT BACK

Martha S.
Daughter of
Simeon & Martha S.
Eastman
Died Dec. 26, 1860
Age 27

Additional Information Source(s)



South Cemetery Harding Hill Rd. Sunapee

Approx. Grave Location Signified by "X"

← Harding Hill Road -

ELLIOTT, Charlotte P.



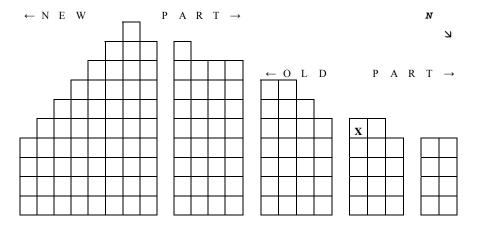
Owner of Record:	Unknown	
Lot Number:	Unknown	
Grave Marker(s):	Headstone	
Other Marker(s):		_

FRONT BACK

Charlotte P. Elliott
Wife of
Richmond Angell
Died
June 1, 1887
Age 62

Additional Information Source(s)

Illegible 1-line verse Beneath age on marker



- Harding Hill Road \rightarrow

South Cemetery Harding Hill Rd. Sunapee

EMERSON, Clara B.



Owner of Record:	Melvin Emerson
Lot Number:	53; 10x15
Grave Marker(s):	Memorial
Other Marker(s):	

FRONT BACK

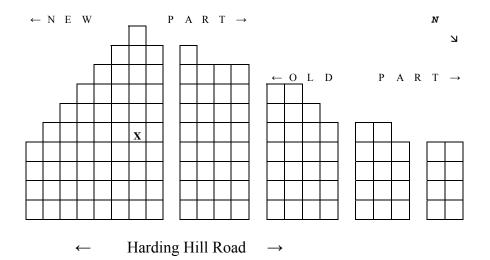
Melvin S. Emerson Sept. 7, 1875 – Clara B. Barton His wife Oct. 12, 1862 – July 16, 1918

Additional Information

Source(s)

"E"
EMERSON
Lot #53 price \$12 issued to M

Lot #53, price \$12, issued to Melvin Emerson 20 Nov. 1918 Lot #53, Melvin Emerson Above name on marker Beneath dates on marker Sunapee cemetery records Deed Book #1, cert 7 Sunapee cemetery records, South Cemetery chart



South Cemetery Harding Hill Rd. Sunapee

EMERSON, Melvin S.



Owner of Record:	Melvin Emerson
Lot Number:	53; 10x15
Grave Marker(s):	Memorial
Other Marker(s):	

FRONT BACK

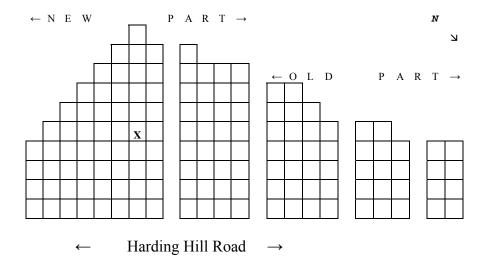
Melvin S. Emerson Sept. 7, 1875 – Clara B. Barton His wife Oct. 12, 1862 – July 16, 1918

Additional Information

Source(s)

"E"
EMERSON
Lot #53, price \$12, issued to Melvin Emerson 20 Nov. 1918
Lot #53, Melvin Emerson

Above name on marker Beneath dates on marker Sunapee cemetery records Deed Book #1, cert 7 Sunapee cemetery records, South Cemetery chart



South Cemetery Harding Hill Rd. Sunapee

FLANDERS, Nancy A.



Owner of Record:	Nancy Flanders
Lot Number:	54 graves 3&4
Grave Marker(s):	Memorial
Other Marker(s):	

FRONT BACK

FLANDERS

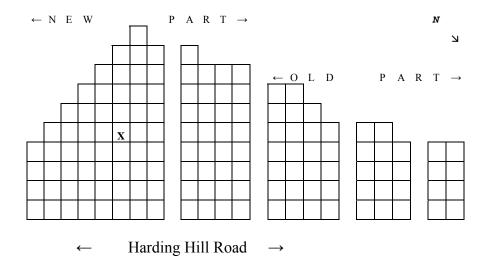
Stephen N.
Feb. 3, 1938 – Jan. 19, 1991
His wife
Nancy A. Greel
Dec. 19, 1936 – May 12, 1999

Additional Information

"F"

"we are together in heaven" Lot 54, price \$300, issued to Nancy Flanders, 4/11/91 Lot 54, Stephen Flanders 1/19/91, grave 4 Nancy Flanders, grave 3 Source(s)

Above name on front of marker Above name on back of marker Sunapee cemetery records, Deed book 4, cert 309 Sunapee cemetery records, South cemetery chart



South Cemetery Harding Hill Rd. Sunapee

FLANDERS, Stephen N.



Owner of Record:	Nancy Flanders
Lot Number:	54 graves 3&4
Grave Marker(s):	Memorial
Other Marker(s):	

FRONT BACK

FLANDERS

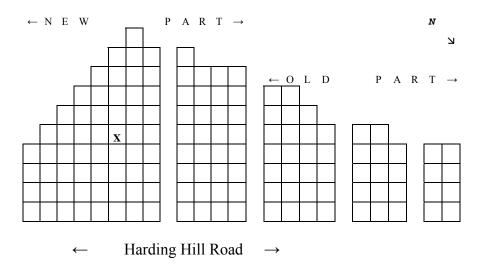
Stephen N.
Feb. 3, 1938 – Jan. 19, 1991
His wife
Nancy A. Greel
Dec. 19, 1936 – May 12, 1999

Additional Information

"F"

"we are together in heaven" Lot 54, price \$300, issued to Nancy Flanders, 4/11/91 Lot 54, Stephen Flanders 1/19/91, grave 4 Nancy Flanders, grave 3 Source(s)
Above name on front of marker
Above name on back of marker
Sunappe cemetery records. Deed book 4 cert 309

Sunapee cemetery records, Deed book 4, cert 309 Sunapee cemetery records, South cemetery chart



South Cemetery Harding Hill Rd. Sunapee

GILLINGHAM, Hephzibah J.



Owner of Record: Unknown
Lot Number: Unknown
Grave Marker(s): Monument

Other Marker(s): Foot markers: Mehitable; Lyman;
Hephzibah

FRONT BACK

[south side] Lyman Colburn Died June 23, 1896 Age 71 years 1 month 16 days [north side]
Mehitable A. Sanborn
Wife of
Lyman Colburn
Formerly wife of
Chester Barrett
Died Sept. 12, 1896
Age 60 years 3 months 4 days

Additional Information

Source(s)

"COLBURN"; Odd Fellows Symbol Hephzibah J. Gillingham, wife of Lyman Colburn, died Oct. 14, 1881, age East side of marker West side of marker

49 years 9 months

PART →

COLD PART →

COLD PART →

X

South Cemetery Harding Hill Rd. Sunapee

Approx. Grave Location Signified by "X"

← Harding Hill Road



Owner of Record:	Nancy Flanders
Lot Number:	54 graves 3&4
Grave Marker(s):	Memorial
Other Marker(s):	

FRONT BACK Stephen N. Feb. 3, 1938 – Jan. 19, 1991 **FLANDERS** His wife Nancy A. Greel Dec. 19, 1936 - May 12, 1999

Additional Information

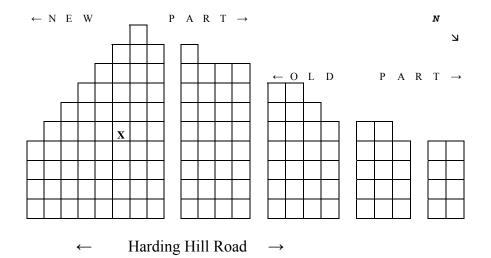
"we are together in heaven" Lot 54, price \$300, issued to Nancy Flanders, 4/11/91

Lot 54, Stephen Flanders 1/19/91, grave 4 Nancy Flanders, grave 3

"F"

Source(s)

Above name on front of marker Above name on back of marker Sunapee cemetery records, Deed book 4, cert 309 Sunapee cemetery records, South cemetery chart



South Cemetery Harding Hill Rd. Sunapee

GREELEY, Abra J.



Owner of Record:	Unknown
Lot Number:	Unknown
Grave Marker(s):	Headstone
Other Marker(s):	

FRONT BACK

Abra J. Greeley
Died
Feb. 7, 1887
Age 63 years 9 months 11 days

Additional Information

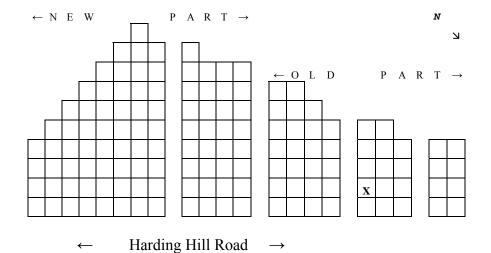
Source(s)

"Dearest sister thou hast left us Here thy loss we deeply feel

Yet again we hope to meet thee

When the archangel's trump shall sound."

Verse beneath age on marker



South Cemetery Harding Hill Rd. Sunapee

GREELEY, Amanda F.



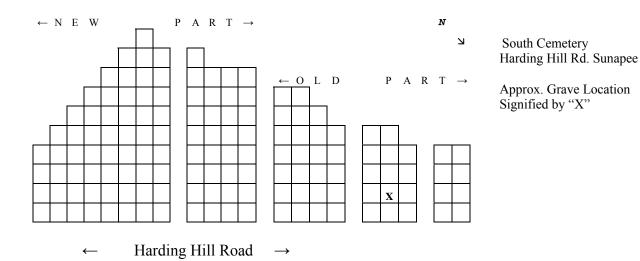
Owner of Record:	Unknown
Lot Number:	Unknown
Grave Marker(s):	Headstone
Other Marker(s):	

FRONT BACK

Amanda F.
Wife of
George K. Greeley
Died
May 21, 1880
Age 38 years 8 months
& 22 days

Additional Information
"Dear wife no sculptured marble can
Tell thy worth."

Source(s)
Verse beneath age on marker



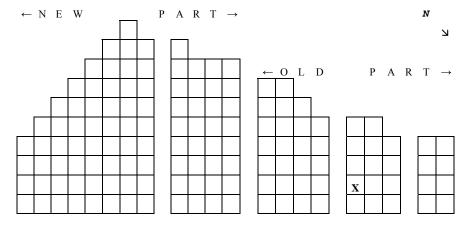
GREELEY, Frank M.



Owner of Record:	Unknown
Lot Number:	Unknown
Grave Marker(s):	Headstone
Other Marker(s):	
·	
•	

FRONT	BACK
Frank M. Greeley Died March 13 1889 Age 30	

Additional Information Source(s)



South Cemetery Harding Hill Rd. Sunapee

Approx. Grave Location Signified by "X"

← Harding Hill Road →

GREELEY, George K.




Owner of Record:	Unknown
Lot Number:	Unknown
Grave Marker(s):	Headstone
Other Mentern(s).	
Other Marker(s):	

FRONT	BACK
George K. Greeley Died April 7, 1887 Age 58 years	

Additional Information Source(s)

"Dearest father we must lay thee In the peaceful graves embrace But thy memory will be cherished Till we see thy heavenly face." Verse beneath age on marker



South Cemetery Harding Hill Rd. Sunapee

GREELEY, Joanna



Owner of Record:	Unknown
Lot Number:	Unknown
Grave Marker(s):	Headstone
Other Marker(s):	

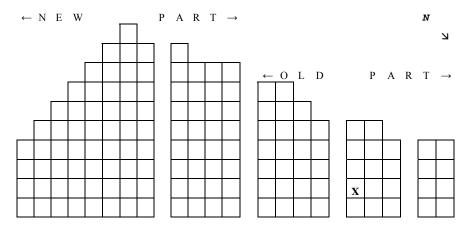
FRONT BACK

Joanna
Wife of
Philip Greeley
Died
Oct. 5, 1872
Age 77

Additional Information

Source(s)

"Blessed are the pure in heart For they shall see God." Verse beneath age on marker



South Cemetery Harding Hill Rd. Sunapee

Approx. Grave Location Signified by "X"

← Harding Hill Road

GREELEY, Martha A.



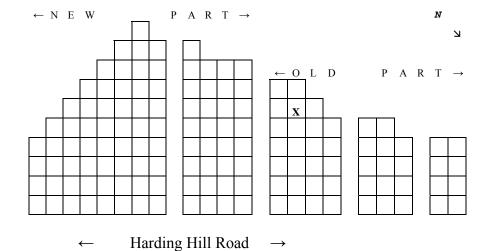
Owner of Record:	Unknown
Lot Number:	Unknown
Grave Marker(s):	Memorial (dual)
Other Marker(s):	

FRONT BACK

Sylvanus Hurd Martha A. Greeley
His wife

July 14, 1831 Aug. 25, 1835
July 14, 1902 July 28, 1913

Additional Information Source(s)
HURD At base of marker



South Cemetery Harding Hill Rd. Sunapee

GREELEY, Philip



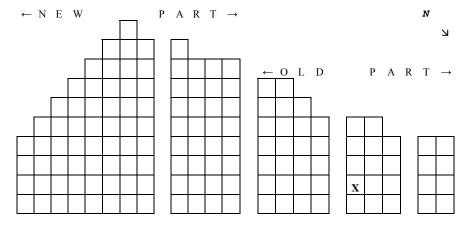
Owner of Record: Lot Number: Grave Marker(s):	Unknown Unknown Headstone
Other Marker(s):	

FRONT	BACK
Philip Greeley Died Feb. 21 `1868 Age 70 years 6 months	

Additional Information Source(s)

"The righteous hath hope in his death."

Verse beneath age on marker



← Harding Hill Road →

South Cemetery Harding Hill Rd. Sunapee

GROSS, Eunice H.



Owner of Record:

Lot Number:

Grave Marker(s):

Other Marker(s):

Corner (4) "G"

FRONT BACK

GROSS
Eunice H. Richard G.

July 31, 1934 –
Eunice H.

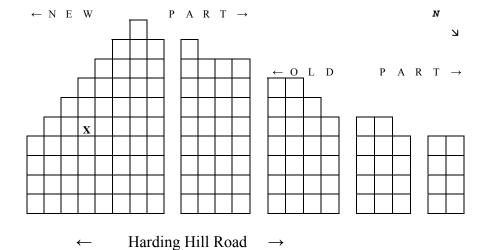
Mar. 12, 1924 – May 26, 1986

Additional Information

Source(s)

Lot 56, graves 3&4, \$100 issued to R. Gross June 1986, reissued Oct 2006 Lot 56, Eunice Gross, 5/26/86, grave #3

Sunapee cemetery records, Deed book 5, cert 279 Sunapee cemetery records, South cemetery chart



South Cemetery Harding Hill Rd. Sunapee

GROSS, Richard G.



Owner of Record:

Lot Number:

Grave Marker(s):

Other Marker(s):

Corner (4) "G"

FRONT BACK

GROSS
Eunice H. Richard G.

Bichard G.

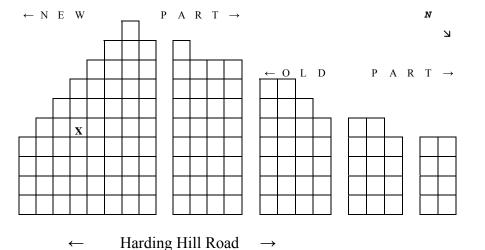
July 31, 1934 –
Eunice H.
Mar. 12, 1924 – May 26, 1986

Additional Information

Source(s)

Lot 56, graves 3&4, \$100 issued to R. Gross June 1986, reissued Oct 2006 Lot 56, Eunice Gross, 5/26/86, grave #3

Sunapee cemetery records, Deed book 5, cert 279 Sunapee cemetery records, South cemetery chart



South Cemetery Harding Hill Rd. Sunapee